### liverpool

regeneration of a city centre

**BDP** 

### liverpool

### regeneration of a city centre

Front cover; Liverpool One site boundary overlaid on the city's historic shoreline. (BDP).



Produced by



### contents

	introduction	4
1	a historical overview of liverpool	6
2	city regeneration	22
3	masterplan evolution	42
4	planning strategy	60
5	concept designs	70
6	the park	98
7	active streets	112
8	beyond 2008	128
	epilogue	136
	acknowledgments	138

### introduction by terry davenport

It's very rare to lead an undertaking that transforms the fortunes of a great city. It's even more unusual for that city to be your home town and place of birth. Because of my personal familiarity it has been a great privilege for me to have led the Liverpool One masterplan team, on behalf of Grosvenor, from the first day of the project. This publication is the story of the masterplan's evolution and the subsequent design development process.

In the summer of 1999 when the Paradise Street Development Area (PSDA) competition was launched, Liverpool was undergoing its first significant regeneration programme for many years. To the south, in Speke, Liverpool Land was progressing major improvements to one of the city's main arrival routes and in the city centre BDP was planning the Ropewalks regeneration initiative. However, prior to these undertakings, the city had witnessed a difficult 20 to 30 year period when its reputation was sadly forged not by the status of its wonderful heritage but by strikes, unrest and political upheaval. However, all that was to change with the council's drive for regeneration, the selection of Grosvenor as the development partner and their subsequent contribution to the city's remarkable recovery.

The challenge for the project team was enormous; to effectively rebuild a 42 acre swathe of the city centre through a 2.4m sq ft mixed use retail led scheme thus leapfrogging the city's position in the retail hierarchy from a lowly 17th national ranking to a top five position. At the same time, to develop the project in such a way that seamlessly linked the development to the existing grain and street pattern of the city's remarkable heritage. All this to be ultimately conceived, designed, approved, constructed

and fitted out in an eight year period plus, of course, all the enormous infrastructure works required for such an initiative.

The public support for the project was evident from the outset. So many disappointments over so many past years meant that the public's appetite for change was tangible. Grosvenor's exemplary consultation process engaged with the community at every level. The overarching public mood was supportive, despite the recognised challenges and inevitable disruption that lay ahead. By any standards the Liverpool One project has been a huge team effort, not least across BDP. Over 60 architects from BDP have worked on the project across four locations, plus the partnering with our French associates - Groupe 6 SA. Our role has included developing and monitoring the masterplan through the life of the project, producing concept designs for six buildings and progressing the executive delivery of nine buildings through to completion; in total well over half of the project. Many successful collaborations were formed, not least through BDP and Pelli Clarke Pelli on the development of the 'Pool and the Park'. The many technical challenges that faced the teams are not encompassed in this design led story but BDP's collaboration with Laing O'Rourke was key to delivering a large part of the western side of Liverpool One with Balfour Beatty also playing a significant role to the east. In addition, BDP's landscape and lighting colleagues led a similar process across virtually the entire public realm,

on the masterplan, concept and executive delivery fronts.

Ten years since the launch of the city's initial brief, Grosvenor and the team can look back with pride at the achievement and the

undoubted impact that Liverpool One has had 5 on the city, its visitors and proud inhabitants. However, more importantly in these uncharted times, the challenge to the industry is how to maintain the regeneration of our towns and cities under a guite different set of circumstances, circumstances which mean that for the UK at least the scale of Liverpool One's achievement will not be repeated for many years to come. Aspiration levels, partnering agreements, delivery mechanisms, planning and phasing strategies will undoubtedly be rescaled to address the next chapter of development. BDP, with half a century of experience and thought leadership, is well placed to respond to the new challenges ahead and we look forward to working in partnership with local authorities, developers, institutions and contractors to continue our success in the regeneration of cities, towns and public places.

Terry Davenport. BDP Director



### a historical overview of liverpool

### historic influences

Liverpool's history has been shaped primarily by its geography. For centuries, the city has capitalised on its natural position at the mouth of the Mersey - from the port activities which catapulted its economy into prosperity, right through to its latter-day regeneration at the water's edge.

Indeed, one of the major natural advantages Liverpool has is that it sits on the Mersey tidal estuary. The historic centre of Liverpool - the former site of the castle, where the crown courts are now located - was on a high point overlooking the estuary. Beneath it was a small creek. This was called, from the Old English, 'Lifrigor pool' or 'muddy creek' - the origin of the city's name - where small ships would take refuge from the huge tidal surge. And so it began.

Much of the city's history is well documented, but there are a few key early milestones that are worth repeating. The first record of Liverpool as a settlement was 800 years ago on its foundation as a borough in 1207, when it was established by King John as a place from which he could embark to Ireland on his military forays. Connections to the country have stayed strong ever since.

It remained a relatively small place until the mid-seventeenth and eighteenth century, up until which point, in the age of exploration and maritime expansion, Bristol had been the major western port of Britain. Liverpool, though, was a focus for Atlantic trade - the triangular run between Africa, America and back again, and was also fundamental to Britain's growing Empire. All of which meant that Liverpool started to establish itself very rapidly as a major seaport, expanding initially to the south.







This page: Top; Liverpool Castle, circa 15th century, by Edward Fox. (LRO). Left; Map of Liverpool, c1650 [Thomas Kaye, 1829]. (LRO). 8 A key date in Liverpool's rapid upward economic movement came with the development of its Old Dock. In 1708, Liverpool's port authorities set up a committee to develop the port, and appointed Thomas Steers to advise on the building of a dock system. Steers was one of the first of England's major civil engineers, having designed a series of canals, but his first recommendation was to abandon the idea of a canal system, and put forward the proposal to convert the Pool into a commercial wet dock controlled by floodgates.

BDP architect director Ken Moth takes up the story: 'Historically, if ports are affected by tidal range, then a lot of the time they can't operate because all the ships simply get grounded on the mud. So on the site of this muddy creek Steers proposed to build an impounded area, a

masonry basin with a gate - it was the world's first commercial wet dock.'

It was also a brave step on the part of the city fathers. 'The burghers of Liverpool basically had to mortgage the town to pay for this to be built', says Moth. 'It was a very bold stroke, but it paid dividends.'

The site of that old dock, the Liverpool Old Dock, sits within what is the Paradise Street Development, or Liverpool One, today - some of the remains of its old wall are still visible through a special viewing window set into the ground on site. The line of the old creek was where Hanover Street winds down to meet the Strand.

Subsequently, more docks were built, until by the 18th century, four wet docks were in operation. Warehousing was also built, and as a direct result the trade in the city grew

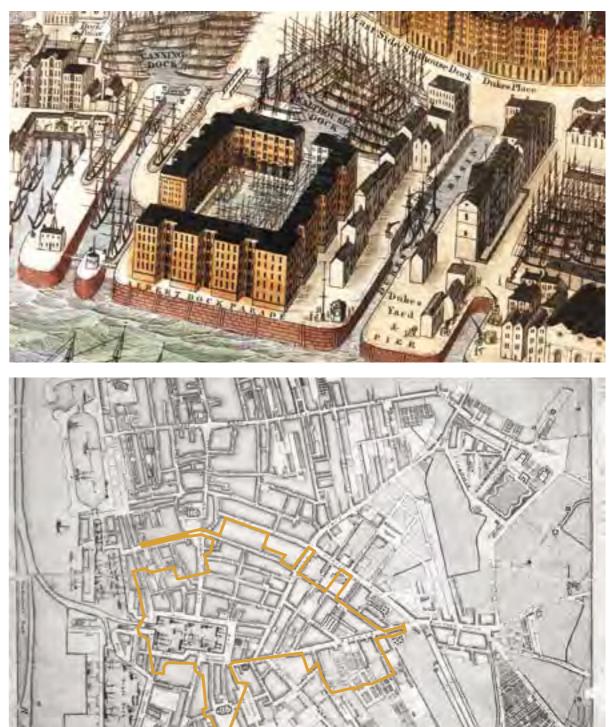
exponentially, along with the rise of Empire and aided by the fact that Liverpool was an Atlanticfacing port.

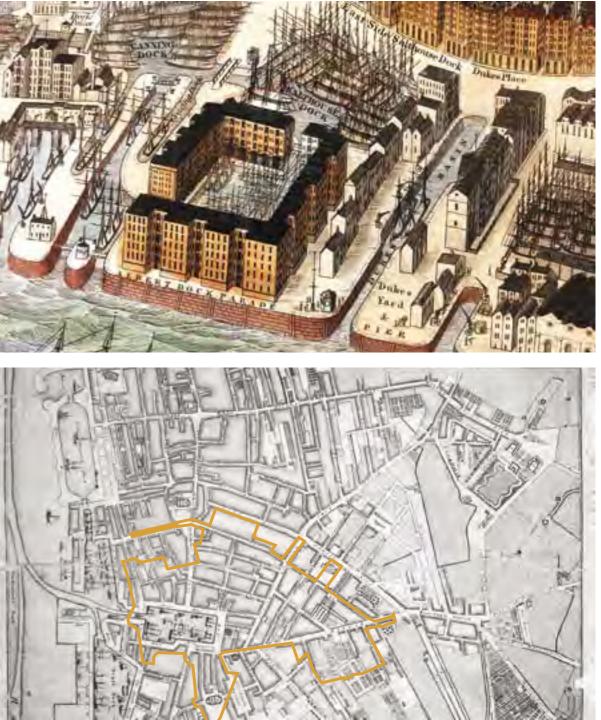
But it was the involvement of the city in instigating these improvements, says Moth, which proved to be the major catalyst.

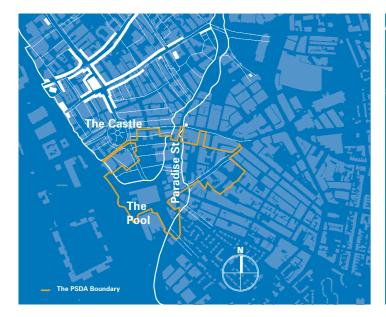
Midway through the nineteenth century a separate body was set up - the Mersey Docks and Harbour Board - which built some 13 miles of wet docks out into the river. The entire major dock infrastructure, starting with the Albert Dock, the Pier Head and all the docks north and south, are all built out into the river on timber piles and feature massive masonry walls. 'It was an absolutely stupendous piece of engineering, the like of which was not seen anywhere else in the nineteenth century', adds Moth. 'But it started off on the Paradise Street site.'

Opposite page: The Emerging City. Figures taken from the PSDA masterplan illustrating the developing street pattern and waterfront (BDP). Left: The Origin of Liverpool. (BDP). Right; Liverpool as a commercial city, c1766. (BDP).

This page: Top; Ackerman's view of Liverpool with Albert Dock in the foreground, c1847. (LRO / LCC). Bottom; John Eyres' map of Liverpool with the PSDA project boundary overlaid, c1765. (LRO).













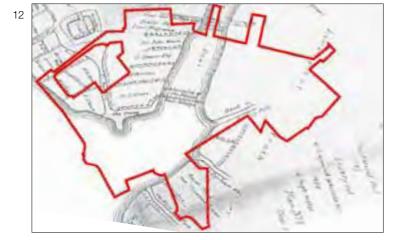


Opposite page: Top; View from Salthouse Dock to the Custom House, 1890. (LRO / LCC). Bottom; Romantic view of the Liverpool Waterfront, 1865. (LRO / LCC).

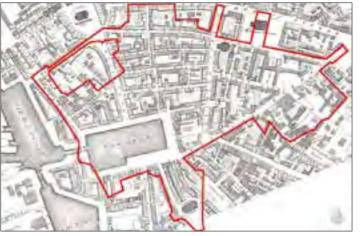
This page: Top; View from Canning Half Tide Dock looking towards Custom House, 1890. (Black & White Picture Place) Right; Albert Dock crowded with Schooners and other vessels, 1924. (Black & White Picture Place).



This page: PSDA boundary outline superimposed over circa 17th & 18th century maps. This clearly shows the location of the old dock and the city's radiating street pattern. (Maps, LRO).



**Opposite:** City evolution. A series of snapshots illustrating the initial growth, decline and re-emergence of the main retail area.



It is worth pausing here to reflect on the historical context, and look graphically at some of the retail precedents and Liverpool's urban grain; to turn the clock back a little. The medieval picture was essentially of a city laid out on six main streets - said to have been designed by King John himself - in an 'H' shape leading down to the river. Liverpool was one of the very few planned towns in the northwest, with this grid of six streets set out on a sandstone ridge alongside the tidal creek of the Mersey. A seventh street, Castle Street, probably came about following the creation of the castle in around 1235 to the south west of the centre. This street pattern remained largely unchanged from the late thirteenth to the late seventeenth century.

But it was in the period between 1680 and 1800 that the city was transformed from having a port that was dwarfed by London's bustling wharves and quays to become the leading provincial port in England. Largely this transition came about through the mercantile elite dominating and establishing a firm grip on urban government. Mercantile networks provided the commercial revolution, the city capitalising on growing sugar and tobacco trades with the West Indian and north American colonies.

Moving on, Horwood's map of 1803 shows a detailed layout of the Georgian port, showing the street layout of roughly rectangular blocks, the frequency of street varying between 30 metres to 150 metres, with the Old Dock occupying an area some 100 x 200 metres to the south west. During the nineteenth century, the general trend was for rear garden courts to be gradually eroded by in-fill development, and for a substantial proportion of Georgian domestic plots to be amalgamated to make way for banks, theatres, office chambers and shops, but on a relatively small scale.

To the south east of the old castle site was the area where all the ropes and rigging were made to serve the maritime industry.

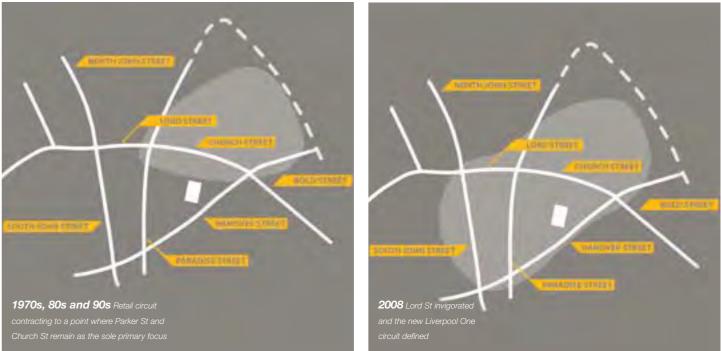
'Ropewalks' were long, external stretches of land where ropes were made, and that is still the name of the wider area today. This Liverpool district was laid out in the eighteenth century on a formal Georgian grid with merchants' houses and warehouses. This was the real Georgian heart of Liverpool.

These historical precedents and street patterns - the city's urban grain - have driven the layout of the Liverpool One site and enabled BDP's designers to look to stitch together the urban fabric and create a masterplan with distinctive urban 'quarters', but more of that later.

This part of Liverpool is very important historically, representing where the city and the port originated. It was certainly a successful format - by the early 19th century, some 40% of the world's trade was passing through Liverpool's docks, contributing to Liverpool's rise as a major city.

It was, in short, becoming a global destination - for trade, people, and culture.





### paradise lost

14 The physical environment, however, was under pressure from so much rapid expansion, so that the rather pleasant eighteenth century ambience of the place was beginning to give way to a densely packed and dirty environment. Population growth was spectacular - moving from only around 5,000 people in 1700 to almost 80,000 a century later, but mostly through in-migration rather than natural growth (morbidity rates were high). People were coming from inland, Ireland and foreign lands - drawn by the port's maritime and trade connections.

In the second half of the nineteenth century, Liverpool's prosperity was being driven primarily by its becoming a great steamship port. This tied it to economic booms in globalisation as it related to the import and export of textiles, mass migration from Europe to the Americas and the globalisation of food supplies - bulk staples as well as long-distance luxuries.











**Opposite page: Top;** A developed retail/street scene with open space - A busy South Castle Street looking towards the Custom House, c1907. (LRO).

**Bottom;** Clayton Square c1923. This and adjacent images also highlighting the city centre tram infrastructure. (Black & White Picture Place).

This page: Top left; Looking towards North John Street and junction with Lord Street (left to right). Established retail activity is evident, c1908. (LRO).

Top right; A view westwards up Lord Street, again showing this area as a popular shopping destination, c1930. (LRO). Bottom; Lord Street/Church Street demonstrating the clearly successful economy in Liverpool at the time, c1908. (LRO). Opposite page: Top & Bottom; Remarkable images of the 1941 wartime bomb damage following consecutive nights of air raids. The majority of historic buildings to the west of Paradise Street destroyed in just a matter of days. (Black & White Picture Place). This page: Bottom; Post war image of the cleared bomb sites with the demolished Custom House mid-foreground. The retained foundations define the footprint of the Old Dock. (LRO).

The twentieth century, however, brought 16 wartime - and both the first and second world wars were to greatly impact on the port activities of the city. The former was the first to pose serious risks to large numbers of seamen and ships rather than simply disrupting trade routes temporarily or serving as a source for government contracts. And the latter the Second World War - involved Liverpool playing a significant part in the subsistence of the country, acting as the chief conduit for supplies from North America. Liverpool was the headquarters of the Western Approaches Command, guiding all the convoys in and out of Britain. But it paid a heavy price, with over 80 air raids on Merseyside during the war. 'Liverpool got absolutely battered during the Blitz and the area of Paradise Street was pasted, over some very intensive raids', says Moth.

Almost the whole of the area to the west of Paradise Street was affected, with many buildings destroyed or damaged and subsequently demolished. In fact between 8 and 15 May 1941, Liverpool experienced a blitzkrieg: 2315 bombs, 119 landmines and countless incendiaries were dropped on the city. Consequently, for many years after the war the area was made up of cleared sites, half ruined buildings or ill-considered, piecemeal development that destroyed the permeability of the area. Even the important Custom House building, which had been built on the site of the old dock once it was filled in, did not escape the bombs.







18





There had been a brief flurry of activity, however. The period following the war involved the city moving rapidly to rebuild itself after its bombardment. An entire new urban infrastructure was laid out (though never brought into reality) with modern civic buildings, shops and transport links, and the economy moved from a maritime basis to one influenced by manufacturing. As the 1950s became the 1960s, the city became a magnet for youth culture. A viable picture of the city moved from the crazed support for The Beatles - arguably the city's finest and longest-lasting export after the Fab Four had found fame in another major European port, Hamburg - to, for a short time, a booming local economy. The Merseybeat sound was forming and extending the identity of the

city, worldwide. The Mersey poets followed. Tourism was consequently given a major boost and is still a large constituent of the city's economy today. In the built environment, latterday manifestations were emerging too. The Roman Catholic Cathedral was consecrated in 1967 and the famous Anglican Cathedral was not completed until 1978.

Following the Second World War, though, the port of Liverpool went into severe decline. Many of the industries that relied on bulk processing - such as sugar and flour - went elsewhere. The heavy industrial exports from the north west of England - such as textiles and locomotives - declined, and, consequently, the local economy suffered.

But it was around this time and during the decades that followed - the 1970s and the

1980s - that Liverpool, like much of the rest of the country, went into a dark recession. Liverpool's docks and traditional manufacturing industries went into sharp decline - the advent of containerisation meant that the city's docks became largely obsolete. Then, in the early 1980s, unemployment rates in Liverpool were among the highest in the UK. The city became an unemployment black spot, and this difficult period of social problems culminated in the Toxteth riots of 1981. Originally blamed on racial tensions, it was later conceded - mainly through the Scarman report that also looked at the Brixton riots of 1980 - that wider social problems such as poverty and deprivation were part of the root cause.

Opposite page: Left; A busy and popular Lord Street with retail frontage all the way up to Castle Street - trams and cars running side by side, c1947. (LRO).

Opposite page: Right; A prosperous business district with echoes of London or even New York, with the famous overhead railway at the bottom of Water Street, c1953. (Black & White Picture Place).

This page: Top; Shanklin's early 1960s vision for the city centre. Constructed model, 1963 (LRO). Bottom; The new face of Liverpool in the early 70s. The St John's Centre looking from Lime St station. The development, typical for its era, replaced many fine buildings including the old market, 1973 (LRO).





The glimmers of a new path for the city, though, were just around the corner. And most of those glimpses of a resurrected prosperity for Liverpool came from one man: Michael now Lord - Heseltine. According to an interview he gave the BBC in 2006, 25 years after his first involvement, Heseltine had taken three weeks off from being environment minister following the riots to see the urban deprivation for himself. Dubbed 'minister for Merseyside' and even 'Mr Merseyside', Heseltine aimed to persuade the private sector it was in their interests to help finance the regeneration of the inner city. He invited bosses of 30 significant financial institutions to take a bus ride around the area, then relaxed planning requirements and offered companies exemption from rates for industrial and commercial properties. As a result, millions of pounds' worth of investment flooded into the area. The Merseyside Development Corporation, established by Heseltine again alongside many other urban development corporations in the UK, spent over £200 million redeveloping Albert Dock and in 1984 used the International Garden Festival to bring about the regeneration of acres of derelict land. 1988's opening of Tate Liverpool further enhanced the feeling that this was a cultural city, additionally enhanced by the establishment in 1999 of the Liverpool Biennial of Contemporary Arts. More recently

still, the work of Liverpool First and then Liverpool Vision has included responsibility for redevelopment of the city centre, attempting to coordinate key private and public agencies in pursuit of wide-scale regeneration and effectively paving the way for modern 'urban living' once more.

After many false dawns, Liverpool's renaissance had finally begun.

Huge investment is now being ploughed back into a city which has a rich asset base of large, fine buildings - it has the greatest number of listed buildings outside London (2,500) and more Georgian houses than the city of Bath, for example. A brief look at a list of its finer works reveals many jewels, guite apart from the Maritime Mercantile City - now a UNESCO World Heritage site. They include Sir Frederick Gibberd's 1967 Metropolitan Cathedral of Christ the King and Sir Giles Gilbert Scott's Anglican Cathedral from the modern era, and Bluecoat Chambers - now an arts centre - from 1711 or the 1855 neoclassical St George's Hall from further back. The latter building was part of the successful bid for Liverpool as the 2008 capital of culture, acting as a springboard from the past and into the future.

Today, Liverpool is being reborn, capitalising upon its natural advantages once more and based on its historic core. Liverpool One is well placed to lead that charge. An important period in the city's history, Heseltine's role as 'Minister for Merseyside' focuses national attention on the city's plight.

"... I would stand with a glass of wine, looking out at the what had gone wrong for this magnificent city'...



... 'The Liver Building itself, the epicentre of a trading system that had reached out to the four corners of the earth, stood defiant and from my perspective, very alone - everything had gone wrong". Rt Hon The Lord Heseltine.

This page: Rt Hon The Lord Heseltine. Opposite: The dilapidated state of the Albert Dock through the 1970s epitomised Liverpool's sad decline and the desperate need for investment. (LRO).

### "...I would stand with a glass of wine, looking out at the magnificent view over the river, and ask myself

### city regeneration

### **BDPs liverpool background**

BDP's own involvement with Liverpool goes back several decades to the early 70s and covers a number of significant commissions. The practice's Terry Davenport vividly remembers a moment which ultimately influenced his career choice and indeed eventual position as masterplan team leader on the Liverpool One project.

'I still recall watching a classic piece of Granada TV coverage,' Davenport says, 'when local architect Ken Martin, later to become my head of school at the polytechnic, argued the case for the retention of the Albert Dock. At the time, and guite remarkably, developers proposed the wholesale demolition of the existing buildings. Ken argued his case around a beautifully set out table with 12-piece dinner service and then, towards the end of his statement, proceeded to walk around it, smashing all of the plates with a hammer! This was fairly compelling viewing and struck home, I'm sure for all who watched, the importance of protecting our heritage from the irretrievable damage of the bulldozer'.

Two years later and BDP was appointed to undertake a significant feasibility commission for relocating the myriad Liverpool Polytechnic buildings into the Albert Dock. BDP architect director Ken Moth was a key member of the team and a previous campaigner against the docks' destruction. Although the plans did not proceed, following a narrow political vote, this first major initiative set an aspiration level for the docks' ultimate regeneration. Via Moth, BDP subsequently undertook the design of the Maritime Museum and the conversion of the Dock Traffic Office into - ironically, given Davenport's anecdote - the Granada News Headquarters during the 1980s.


Fast forward to 1998, when BDP was appointed to lead the 'Duke Street Bold Street' integrated action plan. This important study examined the regeneration framework, and particularly improved linkages, through some 90 acres of the city. Devoid of significant investment over the previous three decades, the study investigated both the Ropewalks area as it is known today, plus the ultimate Liverpool One site. Subsequently, through the emergence in 1999 of the city's retailled regeneration brief for the Paradise Street Development Area, two crucial regeneration initiatives were defined. These areas formed the cornerstone of the city's initiatives for many years and ultimately the framework for the eventual regeneration success.





The Dock Traffic Office renovated in 1987 and converted by BDP to become Granada's new state of the art television studio. (Source unknown).





Opposite; Pre-PSDA. Examples of poor post war re-development, cluttered sightlines and unreadable streetscapes, c2004. (BDP).

This page: Top; A view over College Lane with Bluecoat in the foreground right and the Old Moathouse Hotel on the

left, middle foreground. Note the 'dead end' visually and physically at the bottom of College Lane, c2004. (BDP). **Right;** Typical examples of original warehouse architecture throughout the Duke Street Conservation Area. (BDP).



Views that typified central Liverpool in the late 90s. Poor infrastructure, undeveloped post war sites, typical seventies interventions destroying permeability, little activity or investment, yet a wonderful heritage of older buildings and glimpses towards the waterfront.

The late 90s signalled a period with BDP at the heart of the city's regeneration activity. Winning the 'Duke St Bold Street integrated action plan' <sup>26</sup> in 1998, the resultant report defined the overall regeneration ambition for over a hundred acres of the city centre. At the time, the city's Millennium Project was very much an ambition focused on Chavasse Park. This remained the case through the late 90s in parallel with the emerging PSDA (Paradise Street Development Area) brief for the area defined by Church Street, Hanover Street and South John Street.

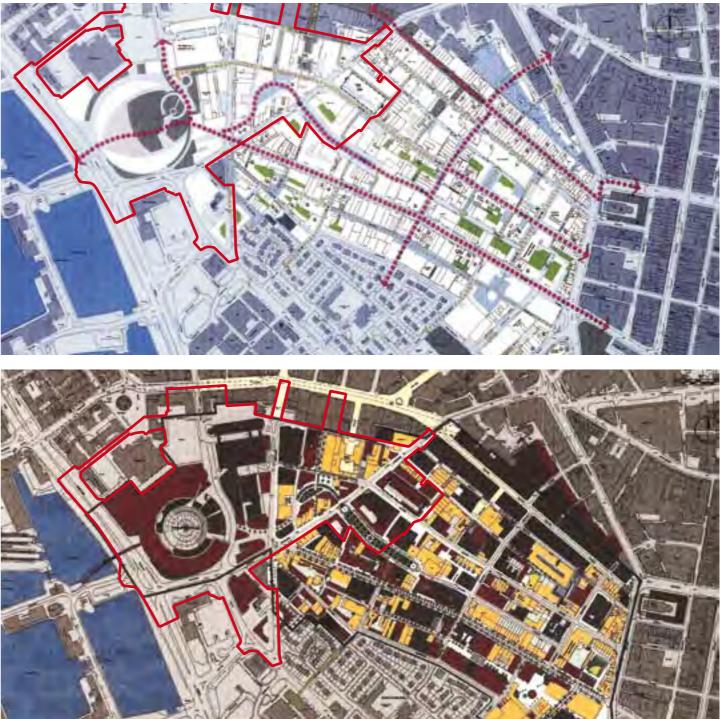
The research carried out in the late 90s by Healey and Baker identified a clear shortfall of 1,000,000 ft<sup>2</sup> of prime retail space in the heart of the city centre.

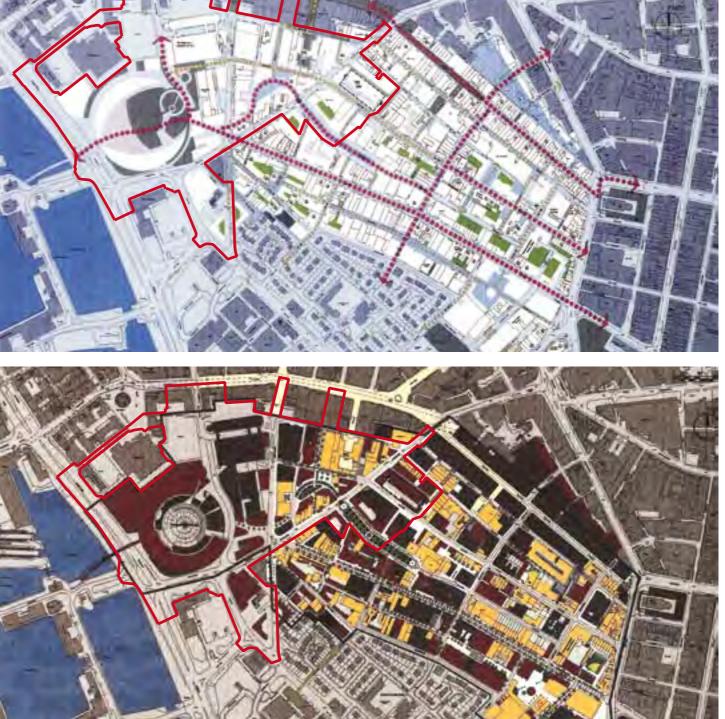
This page: Early BDP urban regeneration masterplans with PSDA boundary superimposed. (BDP). Opposite page: Duke Street Conservation Area i) Movement & connectivity between the city and the new Ropewalks areas, including the Bluecoat Triangle. ii) Masterplanning; Zoned uses and activities.

\_









### 28 This page: Top; Campbell Square - Public realm including street art by Brock Carmichael Architects. Bottom; BDP's Public realm in St Peter's Square; one of several new public spaces created in BDP's regeneration plan for Ropewalks.

**Opposite page:** Successful urban regeneration - Concert Square.

### BDP's commitment to the Ropewalks regeneration continued through the masterplanning, design and delivery of the new routes and public spaces, including St Peter's Square, between 1999 and 2004. Urban Splash's first development a few years earlier in Concert Square signalled the enormous potential.







30 But that success relied on an important initial aspiration. When the Paradise Street project was first being considered as a large-scale regeneration scheme, the fundamental principle was that this should not be a shopping mall just dropped onto the site. Instead, it should take the street pattern and few surviving historic buildings along College Lane, School Lane and Hanover Street - such as the Grade I-listed Bluecoat Chambers and small warehouses behind it - and integrate them into the wider vision. That lost permeability should be regained and it should, it was felt, be more of a recreation of the city centre based on the historic street patterns, with a variety of buildings that celebrate the historic core of the city. This, essentially, is what has been built.

'The development now stitches together what was the surviving commercial core of Liverpool very logically into the new Paradise Street development,' says Moth, 'and it links very well into the Ropewalks area and the old Georgian port of Liverpool. I think the principles have worked well, and the fact that it was recreating a city block based on the old historic streets has allowed a variety of architects to come in and design individual buildings, so you have got that variety of authorship and building expressions. They are important to a city centre.'

### retail therapy

In many ways, Liverpool One has met a need, both in terms of the city and the north-west region as a whole. But beyond satisfying the retail requirements of a shopping community, it has also acted to regenerate a whole quarter,

reconnecting it to the waterfront once more. The competition and development brief was where this process began. Once upon a time, says former Liverpool council leader Mike Storey - now head teacher at Plantation Primary School in the city - Liverpool used to be a 'premier retail destination'. 'I think it was in the top four of retail destinations and it went through quite a singular decline for all sorts of social and economic reasons', he says. Added to this picture was the political dimension, where government legislation allowed a boom in out-of-town retailing opportunities, throwing up rival developments such as the Trafford Centre and swinging the commercial pendulum Manchester's way. Furthermore, despite a 'town centres first' policy from government, retail in many UK city centres was - and is - still finding it tough.

What was needed was a 'step change', to bring Liverpool's centre up to scratch, to outshine local rivals and prove worthy of a major European city.

'We looked at retailing and said we needed to do something about this', Storey recalls, 'so we brought in Healey & Baker to look at the whole retailing issue.'

The specialist consultant's main conclusions then, in the late 1990s, were that, first of all, Liverpool needed to grow its retailing offer. Secondly though, cites Storey, in doing that, the council and other interested parties needed to be careful to avoid weakening the city's central retail provision. In other words, locating the development was a delicate issue. The kinds of shops on offer would also be important in order to lift the tone. Storey again: '[The Healey & Baker report] also said that retailing had become very, very cheap - it was more at the bottom end of the market, more for younger people, less for affluent shoppers and there wasn't the variety, particularly in fashion.'

Liverpool Vision chief executive Jim Gill says this retail plan was crucial, and became embodied into the strategic regeneration framework of his organisation - the UK's first urban regeneration company.


But that location issue was a key driver. This was highlighted by other factors. For example, when Storey became leader in 1998, there was a proposal from developers called Intercity to develop King's Dock. Storey's council rejected it because it was thought that this might draw too many shoppers away from the centre and only serve to help kill it off. Healey & Baker was asked to look at possible locations, and came up with the location bounded by Hanover Street, School Lane, College Lane and Chavasse Park. At the time, this was called the Paradise Street Development Area, or PSDA. The report, in short, had gone down well. Storey again: 'We embraced everything Healey & Baker said - it seemed to make sense to us, an extra two million square feet of retail.'

The next step was to get developers interested in taking the proposal forward. In 1999 the competition for the site was launched and drew a surprisingly 'blue-chip' set of names. Seven made the cut from the initial tranche. Hammerson, Multi Development Corporation, Capital Shopping Centres, Lendlease/Land Securities, Westfield, Peel Holdings and Grosvenor/Henderson were shortlisted. (As an aside, Storey says he was even offered an all expenses paid trip by Westfield to fly out and view some of the firm's work in Australia - which he obviously declined, citing the UK's tighter regulations on such matters.)

But it was apparent that the council was clear-sighted in its objectives from the outset, always a help from a client body to any development programme.

'We made some very strict rules about what we wanted', Storey says, 'We said we did not want a giant mall under any circumstances. Giant malls were out. We wanted to use existing street patterns and we wanted also to ensure that listed buildings and buildings of significance were kept. We wanted to work with local architects on schemes, we wanted to try and develop and link the waterfront with the new retail area.'

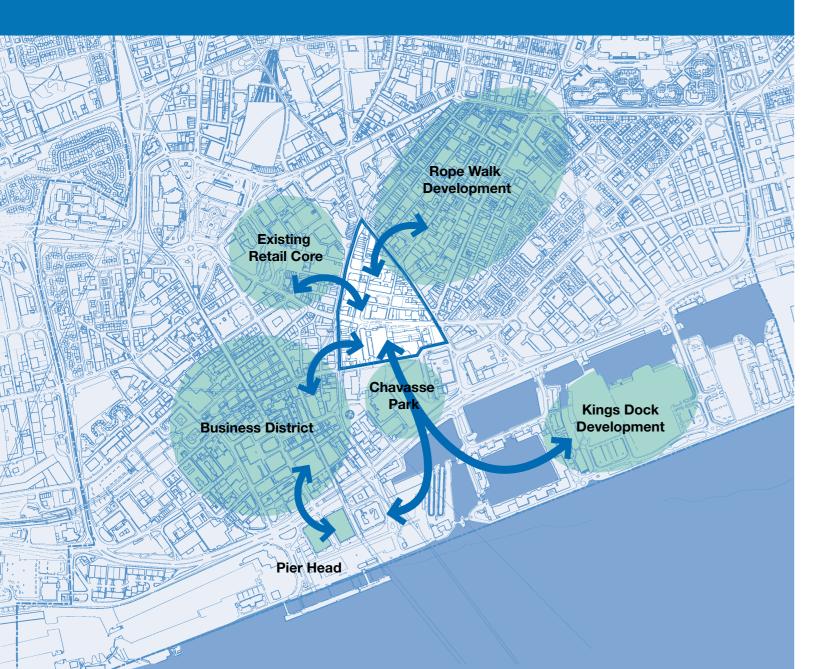
Part of this motivation was against the mall principle and in favour of the notion that cities are about an all-weather experience. So the council remained obdurately against malls, even during the developer selection process, when they were urged many times to reconsider. Partially this pressure from the developers was because, to some of those firms, the mall process might have been a good degree simpler and cheaper. Storey, though, wanted the 'hustle and bustle' of a New York or a Dublin, and feels vindicated today that he chose the right direction. 'It's one of those moments where I'm proud we stuck to our guns'.

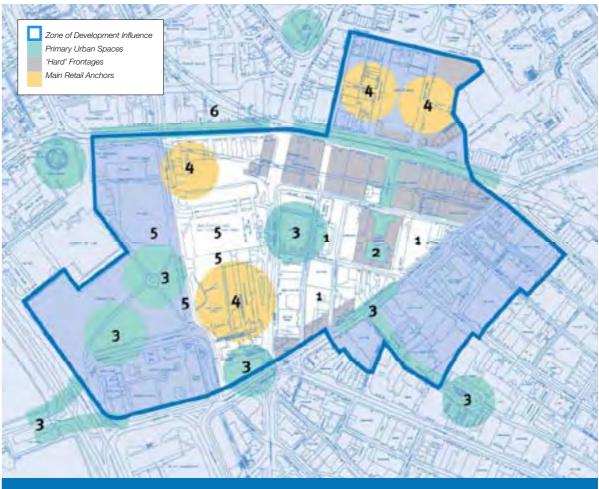




Above: Produced by BDP, the cover of Grosvenor's original 'expression of interest' to Liverpool City Council in response to the PSDA development brief. One of over 30 submissions made to the Council in August 99 by major national and international developers. (BDP).

**Opposite:** One of the key diagrams produced in the first few weeks of the project. Strategic analysis examining retained buildings and streets, anchor positions, integration of public space and key linkages. Many of these initial thoughts were carried through and executed in the final scheme.







- 2 Bluecoat Chambers.
- 4 Main retail anchors.
- 5 Core retail elements potentially on more than 1 level in part. 6 Reinforce linkages with Mathew Street & Cavern Walks. New Department Store strengthens Lord Street.
- New Civic space created at heart of scheme.
- secondary retail north of Church Street.
- Need to consider dedicated service & parking access serving below ground to both Paradise Street and Chavasse Park sites.

33 This page and opposite: Extracts from the submission documents. (BDP).

Opposite page: Zones of influence, analysis of city districts. (BDP).


### This page: Bottom left;

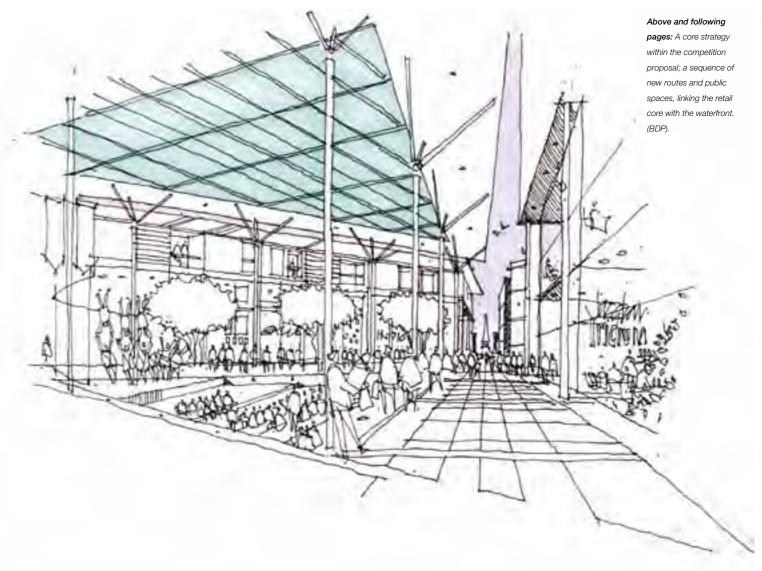
Liverpool Vision's core strategy for the city's regeneration drivers.


1 Smaller retail/mixed use elements responding to Rope Walks scale.

3 Necklace of quality urban spaces created linking Rope Walks & Kings Dock.

34 This page: Early concept sketches showing potential cityscapes. (BDP).
Top; Looking towards junction of Lord Street and Castle Street from Queen Elizabeth Law Courts. (BDP).
Middle; Riverside view with Liverpool One to the right.
Bottom; View from the Strand looking up to the head of the park. (BDP).





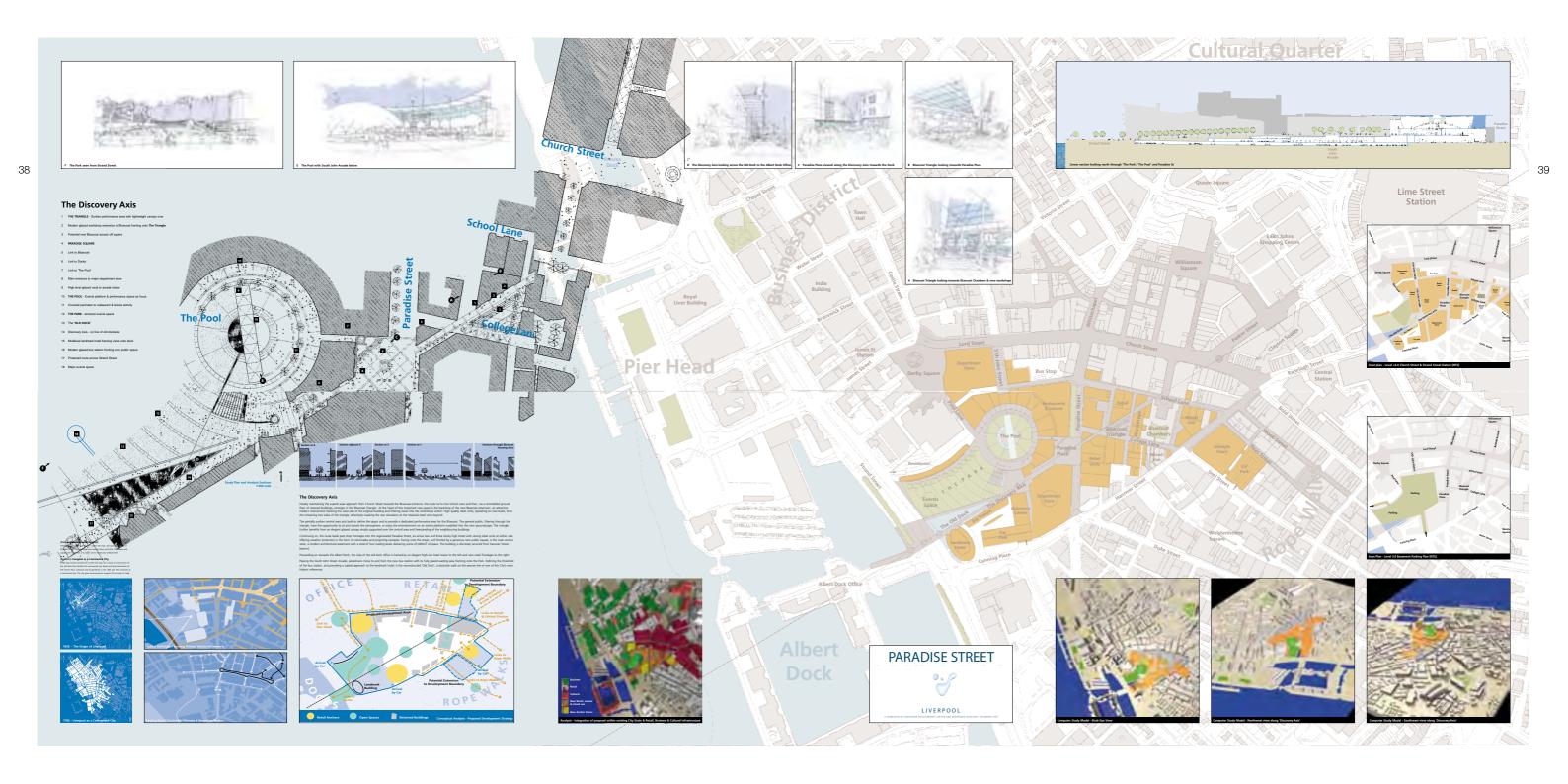


This page: The early vision 37 of the leisure focus at the head of the park, single level South John Street to the left. Remarkably similar to the final Liverpool One layout. (BDP).

Below; Looking along Thomas Steers Way (Discovery Axis) over the Strand to the Pump House Pub and Albert Dock. (BDP).

### Following page: the original 6 panel competition submission. A comprehensive vision for the integration of this major project into the

heart of the city. (BDP).



### 40 'I think it's made a huge

### difference', he says. 'Never mind the whole issue of thousands of jobs during the construction, there are also thousands of jobs in retail and management and leisure that have been created. And I think the scheme for the first time ever has actually linked the waterfront with the city centre.'

former Liverpool council leader Mike Storey

### local heroes

Local voices were clearly an important factor, right from the beginning, and early instincts about the correct way forward would prove decisive. As a born and bred Liverpudlian, BDP's Terry Davenport is proud to have played a leading role in the development. 'I was involved from the first day of the project and vividly recall sitting down with John Bullough at Grosvenor in an oak panelled room to discuss the strategy for the development competition. It was an exciting time, and we quickly established a template to take the initial expression of interest forward. The core principles of the scheme - a triangular retail circuit, an intervention onto Lord Street, a sequence of public spaces, strong linkages, the principle of undercroft parking, the aspect of the sites, fine buildings and streetscape were all established in the first few weeks of our thinking.'

Following Grosvenor's shortlisting, work continued apace on the competition submission during autumn 1999, with Rod Holmes joining the team in October. Needless to say, it was a fairly intensive period with pressure on all fronts given the significance of the project.

The shortlist was whittled down to four, after which there was an appraisal from officers and elected members. Then it was down to two - Hammerson and Grosvenor. In the end the panel was split on the decision and - surprisingly - not along party lines. Storey's casting vote sealed it for Grosvenor, but only after much thorough discussion and debate and a clear-the-head walk with David Henshaw, the then chief executive of Liverpool City Council. Storey again: 'He said to me, "what do you want, Mike?" and I said, "I just feel that the chemistry is right - I'm terribly impressed with what Hammerson wants to do but I just think the chemistry is right with Grosvenor".'

Other 'local' connections may also have helped, with Grosvenor former executive chairman the Duke of Westminster's home across the way in Cheshire. But in the end, after much more discussion, the panel had voted unanimously for Grosvenor. 'And they have been everything we hoped they would be', Storey says. 'All the way through the process, we set up a members' working group of four or five members, and with each development the architects have come and presented and we've looked at buildings.'

Liverpool Vision had opted for Grosvenor too, says Gill, mostly through the then chairman Sir Joe Dwyer, shortly before Gill arrived on the scene. 'Joe always said that his recommendation to the city was to go with Grosvenor because of the nature of them as a company', he says. 'I think they were really selected on the basis of an approach, which was broadly one of "we'll work with you to create a quality retail location in the centre of the city".'

Liverpool Vision's role was, in Gill's words, to keep a watching brief, helping to sort issues as they arose, and hosting visits for investors with Grosvenor. 'What I think Grosvenor got out of that was that here was a city centre that had a clear plan, and had a commitment through an urban regeneration company', says Gill. The tri-partite arrangement of the city council, regional development agency and English Partnerships could offer a powerful context for investment. 'It gave Grosvenor confidence', says Gill, 'and Grosvenor was able to transfer that confidence through to their investment partners.'

Throughout the ensuing early processes the engagement between members, Grosvenor and the architects was 'amazing' and unprecedented, believes Storey, with the team using design analysis and workshop sessions to determine five key objectives. These were essentially to: differentiate the development area from other parts of the city and other cities in the UK; provide a robust framework to enable architecture and landscape design of the highest quality; be inclusive to the needs of all; and to take a comprehensive approach to the regeneration of the area and its integration into the city centre.

BDP worked hard on analysis diagrams to set principles for the masterplan, evolving into a vision of different 'quarters' within the scheme, but all integrated with the existing fabric of the city.

The result has also impressed Storey, with, he believes, far-reaching implications for the city's status.

'I think it's made a huge difference', he says. 'Never mind the whole issue of thousands of jobs during the construction, there are also thousands of jobs in retail and management and leisure that have been created. And I think for the first time ever the scheme has actually linked the waterfront with the city centre.'

Gill agrees, calling the process 'an exemplary way to go about things'. The

approach to working, creating a 'shared vision for what the area should be about', was a strong one. 'The masterplanning process was one that engaged a lot of people and engaged the public', says Gill. 'Very importantly, it engaged not just professionals in the city council but members as well.' The process set a clear agenda with regular, frequent meetings that brought about a real dialogue. 'You could say that the masterplan and the key elements that make up the masterplan - which was the way the retail area was structured - were the results of very real engagement', Gill adds. 'Not just consultation, but very real engagement.'

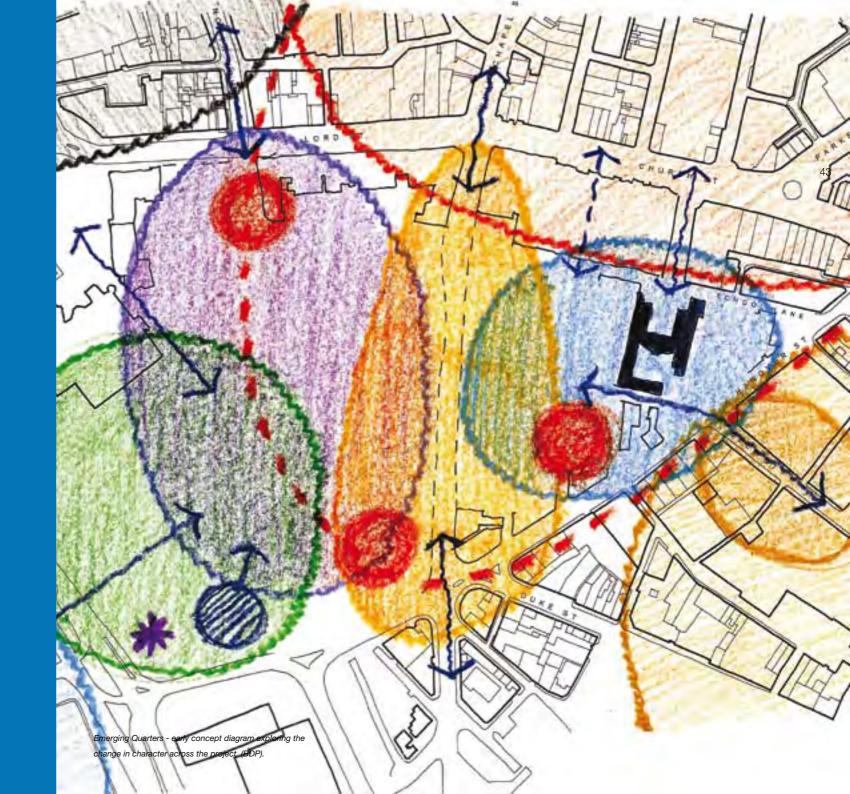
This has led to 'stupendous, spectacular', high quality - and long-lasting - results for the city, replacing a scruffy, scrappy local environment, and helping to shift the centre of gravity closer to the waterfront. 'In terms of the physical fabric of the city centre and therefore what it's offering, Liverpool has caught up with most of what it's missed in the last 40 years', says Gill.

Allied to the developments at the pier head and the new museum, and to King's Dock, Liverpool One's competition process and development brief has created linkage and prosperity, even beyond figures originally predicted by Liverpool's successful European Capital of Culture bid, which foresaw an extra 1.7 million tourists and the creation of an extra 11,000 jobs. 'We've exceeded those figures dramatically', says Storey. 'It's a good story to tell the kids.' 'The masterplanning process was one that engaged a lot of people and engaged the public', says Gill. 'Very importantly, it engaged not just professionals in the city council but members as well.'

'You could say that the masterplan and the key elements that make up the masterplan - which was the way the retail area was structured - were the results of very real engagement', Gill adds. 'Not just consultation but very real engagement.'

### masterplan evolution





44 Developing the masterplan for Liverpool One lay at the very heart of forging its success as a place - a seamless reconstruction of the city, rather than a corporate, gated, no-go zone after dark.

BDP was central to this process, working to harness the different architects together and melding the development's different quarters and atmospheres - using a viable city-building ethos based on urban blocks, streets, spaces, views and no little sense of delight.

Rod Holmes, the Grosvenor director held in high regard by all concerned with the emerging scheme, recalls the starting point for the masterplan was a background of the new urban agenda and Lord Rogers' report, Towards an Urban Renaissance. 'We had also been talking about thinking again about shopping centres as we moved back out of the 90s recession', he says. 'We began to think that maybe we should start from scratch, as it were, to think afresh about what shopping environments were like.'

It helped that Liverpool City Council had given Grosvenor a high-quality brief to aid this process, emphasising the importance of good linkages into the adjacent areas of the city. 'That was one of their requirements, and they used the word 'permeability", says Holmes.

The brief stemmed from the Healey & Baker retail report, as we have seen, and it was the view of Grosvenor, BDP and the city that the resulting project should try to use the street pattern, rather than fight it. Rather than create new forms, it should work with the grain of the city. Partially this view stemmed from Holmes' own experience of working in places like The Hague in Holland, but it was also something of an instinct about the map of Liverpool and the realisation that things radiated from the spot where the city sprang from - the Pool and the dock. 'I had a gut feeling that in the 50s, 60s, 70s and 80s', says Holmes, 'wherever we'd buggered around with the old street pattern, we'd almost always got it wrong; we ended up with weird streets that didn't go anywhere. It generally created funny situations in cities.'

One such odd scenario was the development of the St John's Centre in Liverpool, with its rear facing one of the great neoclassical buildings of Europe, St George's Hall. Holmes embarked with BDP leading the masterplan team, having developed the schematic principles during autumn 1999 in the first round of the competition. Going forward, it was a case of working with the city from first principles - assessing people's aspirations and questioning afresh. This was around November 1999. BDP urbanism director Richard Rees says a lot of work by himself and Terry Davenport went into preparing the bedrock for the masterplan to progress in what was, looking back, a crucial period. By early 2000, Holmes remembers, a general arrangement for the proposed development had been arrived at, and the early months of that year were spent honing and working this up, starting with the street pattern, trying to create viable shopping circuits, working to get a good, vertical mix of users. It was also spent locating particular developments in the wider scheme in the right positions, along with public transport facilities and parking.

In April of 2000, Rees and BDP chief executive Peter Drummond joined the team for the critical next six months of the masterplan stage. The main problem at this time, recalls Rees, was that the design was not producing enough retail space. The competition had worked well in terms of creating the right atmosphere and feel, but it did not appear to do the job in terms of sheer numbers. 'Myself, Peter Drummond and Terry got together for that period and went back to first principles on the masterplan', says Rees, 'and the little scribbly sketch of making the connections and the regional circuits work on the site was actually the critical one in terms of bringing the concept forward.'

The other main move was to make South John Street a two-level space, a substantial change at that point and potentially significant for the character of the whole development. Rees again: 'What we were trying to do was draw people south from Church Street downwards and we were trying to get them to experience a variety of different spaces.' At this point, regular working sessions were being held with the city's team, in particular Healey & Baker, to thoroughly test a wide variety of twolevel solutions in order to maximise value.

Moves were made to bring distinct characters to different areas, largely drawing on the historic buildings in those areas and the network of streets around Hanover Street. This had the effect of pulling people through, whilst the masterplanners had to simultaneously make allowances for things like an early tram proposal down Paradise Street. As it turned out, this was something which never materialised, although the capacity is still there if the concept is revisited. Another constraint was on height, especially around Bluecoat, and the designation of World Heritage Site status. Both created a sensitivity with English Heritage on scale and other matters.

Following a hectic Christmas period, the hybrid planning application, contained within dozens of large cardboard boxes, was submitted to the city council. Design development and consultations, not least with Mersey Travel, continued through 2001. By this time the eastern side of the development, with its six detailed applications, was getting there, but to the west of Paradise Street much work still had to be done. 'Then we had a workshop', says Holmes. 'I guess it was the spring of 2001, where we invited Terry Farrell, Rafael Viñoly and Cesar Pelli.' This workshop was held in the Athenaeum with the three world famous architects, brainstorming principally concerning the western side - in a bid to try to resolve it in urban design terms. But it also grappled with other guestions. How could the waterfront be dealt with? How about the Strand? At this stage, people were still talking about the possibility of bridging over the main thoroughfare. Holmes recalls how BDP director of architecture Terry Davenport reaffirmed an important notion at around this point. 'His expression was the 'discovery axis' - a direct line of sight and pedestrian movement between the pediment of the old Granada Studio on the Albert Dock and the core of our development in this triangle. That expression, 'discovery axis', stretched for a long time until we eventually renamed it Thomas Steers Way after the engineer who designed the Old Dock.'

Pelli's firm, Pelli Clarke Pelli Architects, was selected to work on the project, principally because, as Holmes relates, it was felt that they had done more analysis than Farrell or Viñoly. 'They had pointed out to us that there was a slight kink in the alignment of the Mersey, and that resulted in a different set of urban grids, the very rigid grid of the Three Graces waterfront from James Street and then the much more complex arrangement of the alignment of the streets around the Ropewalks.' Pelli came up with the idea of resolving them by using an elliptical shape and then, later on, another inside, with the second ellipse on the ground being the shape of the park. The park was an ambiguous space because it was both ground and roof, says Rees, and forms a side to a street as well as being an edge to the park. Critically at this stage, Davenport recalls, the agreement with Mersey Travel to relocate the bus interchange to Canning Place unlocked a number of previously challenging restrictions.

All the while, though, the masterplan sought to retain the compactness of the city. The model for South John Street, with its two big department stores, emanated from recognised European examples. Rees points to very clear examples of the Netherlands experience and the benefits that it brought to the wider project. 'The Dutch lesson was that you could create an intense retail environment using streets as opposed to an enclosed space', he says. It was also a mission to get as much variety and spatial quality onto the project as possible, so that it was really a city experience, rather than an architectural one. As it reached its endgame, the project was built largely to the original masterplan. And the point about a good masterplan is that it sets the parameters at just the right level, Rees adds. 'We had to get those parameters so the architects could deal with the blocks they were given in just the right manner, and not restrict

them too far', he says. 'The masterplan should 45 be a neutral stage where you keep a bucketful of opportunities available for you to develop further.' By contrast, a poor masterplan is one which is overly deterministic, and sets too many stringent codes.

Over on the eastern end of the scheme, meanwhile, development plans involved debates about whether Grosvenor should, as was originally intended, use Church Alley, the street in front of the Bluecoat Chambers where it connects into Church Street. Should this part be used as a linkage back into Church Street opposite Marks and Spencer? Ultimately this meant acquiring an old Top Shop/HMV building, a move resisted by Grosvenor for some time. 'It was the only way we could get enough depth on both sides of what became Peter's Lane', savs Holmes, 'With the arcade, we needed trading on both sides of Peter's Lane.' The move was challenged, but emerged victorious, at public inquiry.

Sightlines to important buildings were also an important part of the emerging picture, with Terry Davenport a key driver of this process, particularly with regard to the Liver Building from along College Lane and another glimpse from School Lane. Another was to maintain views of the pediment on Albert Dock, Later. one of Holmes' own interventions was to install a small view 'scoop' to allow views of the cupola on Bluecoat. Similarly, views of the Anglican Cathedral are protected as much as possible. BDP established all of these sightlines as an integral - and important - part of the masterplan. 'As a result, you know exactly where you are in Liverpool', says Rees of these sightline orientation devices. None of the streets is the same width and each

46 building has a different set of grids, again contributing to a feeling of surprise and delight, he adds. The Liverpool One scheme as a whole is largely informal, with the park's oval and the axis of discovery the only semblances of formality.

Permeability was of course the other main strand, and that key early requirement from the city council. Holmes is a firm believer that Liverpool One had to be a part of the city. 'We always knew that we would have to connect it absolutely, seamlessly, without gates, barriers, revolving doors - anything', he says. 'We would have to be open contiguously with the existing shopping area. People now are not entirely sure where one begins, and that is how it should be.'

Trevor Skempton, formerly head of architecture at Birmingham University, was brought in to help in an urban design role on the City Centre Development Team, pushing to bring forth some of the principles on urban design that were then being espoused and adopted by the Commission for Architecture and the Built Environment (CABE) and others. Skempton relates another interesting anecdote about linkages on the project. The 'zig-zag' stair came about through pretty unusual circumstances. The feature occurs on the Allies and Morrison-designed building

at Liverpool One. Initially the masterplan had proposed a cut at that point, and Allies and Morrison's early proposal was for twin escalators with a staircase up each side, drawing on examples in Lisbon and in Montmartre in Paris. But, recalls Skempton, the building inspector, Keith Bold, intervened. 'It wasn't his remit because it is an external staircase, but he was asked about it and said, "well, I'm afraid, it may be alright in Lisbon or in Montmartre but in Liverpool on a Friday night, with a night-time economy, people tripping up and down from the park down toward the Ropewalks... it's just not on. You need to have not only landings every so often but a change of direction on the landings".

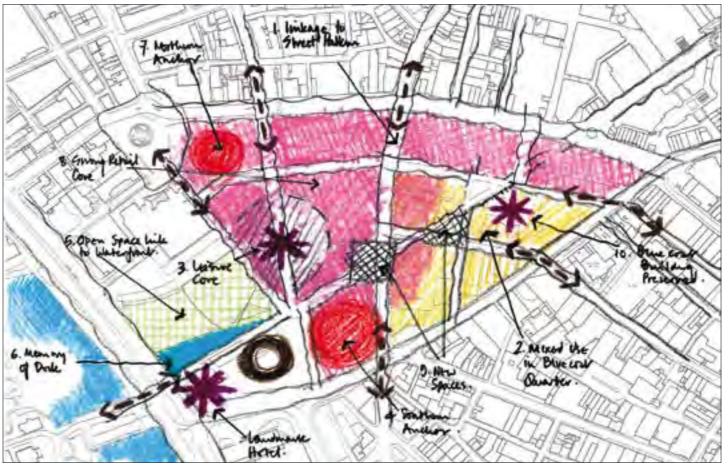
The architect took it on board and another feature was born. 'But it's a landmark that's not contrived', says Skempton. 'That's the nice thing about it. It's actually arisen out of a collective process.' It was also a good symbol that debate had clearly led to concerns, which had led in turn to a speedy and stylish response. And, as Rees emphasises, it showed that the masterplan was not a restriction on creativity.

Permeability as a whole is successful insofar as Liverpool One basically faces in all directions, says Skempton again. 'And within the scheme there is enough complexity so people can wander – they don't have to follow a prescribed retail triangle or prescribed route. They can wander around and then they're never quite sure when they're in Liverpool One and when they're in the rest of the city.'

It was also quite a move, says Rees, to break through a building on South Church Street after experimenting with different diagonals. The layering of the site makes it possible to go up and over buildings as well as through them, and there are thresholds and belvederes throughout the site because of that.

As highlighted, the decision to go to a system of multi-level shopping was another key point in the development of the masterplan. Rees points to a contretemps with CABE about the use of escalators in streets, which the commission viewed as non-natural methods of movement that were too mall-like. Holmes admits he struggled with going multilevel, and points to Healey & Baker as having driven the importance of the issue home as a way of trying to get more value out of the site. 'When we originally started discussions with the council, there wasn't enough residual left over at the end of the costs against the value to assemble the site', he explains. 'So, all the time we had to add value. The scheme grew and joined course with those discussions.'

Skempton points out that it is only



Above: The first steps – initial development of the competition proposals and statement of core objectives. (BDP).

48 two retail levels, and both John Lewis and Debenhams can be accessed at both. 'It's quite cleverly done by BDP that both levels merge effortlessly into ground at one end or the other', he says. Perhaps, though, there was an even more subtle dimension to this multi-levelled approach, too? 'I think there was a conscious attempt here, on that particular street, to reference the shopping mall', Skempton believes. 'It's almost like an ironic reference, even though we're all trying to get away from the mall.'

Permeability is improved by the Castle Mound end of the project to the north-west, says Rees, aiding the way people can feed into the scheme at different levels. The big blocks needed to be overcome, and Rees believes this has been achieved, with the masterplan resulting in a very 'celebratory scheme' in the way it ushers people around.

The mix of uses - shopping, leisure and residential - is also an important constituent in urban design terms, since as you link such uses, you make them permeable, and thereby increase activity. 'People have been persuaded that a healthy slice of city is going to be a good place to be', says Skempton. 'I think in that sense, BDP has done very well, and has accepted that there are compromises in it. But I think the permeability is good.'

The process of getting the best from the many different architects contributing their designs to the whole Liverpool One project masterplan was another important element in achieving what the masterplan laid out as a series of objectives. For each building, the masterplan team provided a comprehensive

brief. After that, each design as it got past preliminary stages went under the noses of the council leader, senior council politicians, and workshops involving Grosvenor and its equity partners; anybody, in fact, that Holmes felt might have something useful to say about what was being shown. This became the Thursday review. Every Thursday morning, designs were reviewed at different stages, starting with the member working group and architects talking about their schemes and the wider Liverpool picture. It was a good, iterative process, involving Holmes, Davenport, other BDP colleagues, contractors and others. 'They were almost invariably goodnatured, well-structured', says Holmes, and they often included quantity surveyors talking about design issues, alongside girls from the information centre offering their views. 'For me they were the most enjoyable, most successful, most stimulating part of the whole process', says Holmes. The public meetings where Grosvenor and BDP presented their plans were similarly provoking, enlightening and productive.

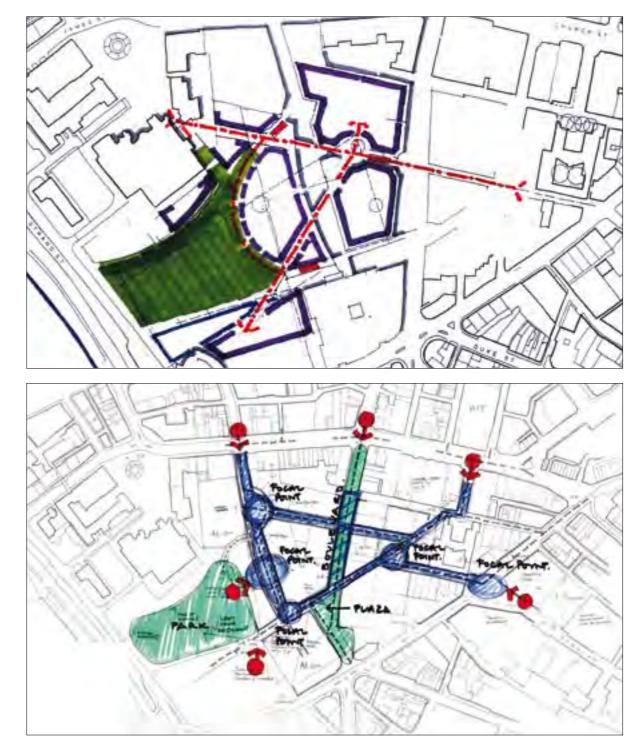
The masterplan proved robust and flexible enough to be challenged, too, says Trevor Skempton, since it allowed space for buildings of a maverick nature, such as Piers Gough's 'Bling Bling' building for hairdresser Herbert, a flamboyant Liverpool character. This was a rehousing of a building that was within Paradise Street, and on the strength of his performance here Gough was invited back to compete for another on the site (which eventually went to Glen Howells Architects). 'What we were trying to do', says Rees, 'was create a matrix of opportunity. And that's what we did.'

Ultimately, the lesson of the masterplan to Skempton has been that the extraordinary complexity of having so many architects and design teams involved will be rewarded, both the for the developer and the city, in the long term. 'Because what they don't want is for the thing to become obsolete again in 30 or 40 years and have another cycle of renewal. Liverpool doesn't need that. Cities don't need that, on this scale. And I think they've a really good chance that this is a graft into the city that will take.'

Rees agrees. Liverpool One's main success, and the enduring success of the masterplan, is that 'it doesn't feel like something that's been applied to the city in a big, gestural way. It feels like what it should be', he says, 'which is a mixture of different types and designs of buildings.' It is also, he believes, lifting Liverpool's standing on a European scale up several notches.

But perhaps the main secret to achieving the masterplan's key principles, however, has been having a committed design champion to see it through. Trevor Skempton is full of praise for Holmes' management style. 'Rod Holmes was a champion of quite extraordinary tenacity', he says. 'I can't praise that element of Rod's work enough. Rod's a control freak, which can be an unattractive quality. But his sophistication in approaching and dealing with architects was extraordinary.'

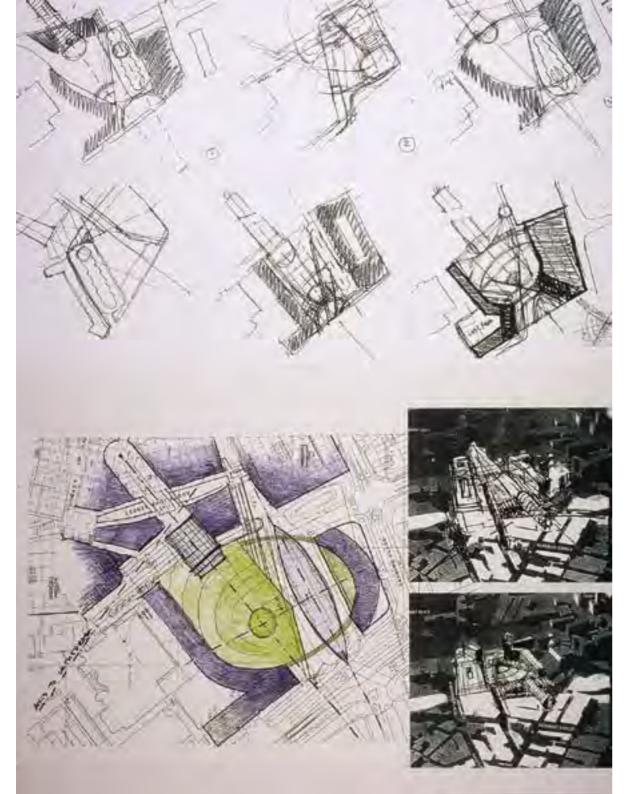
Holmes himself agrees that large scale projects do need a focus. 'You always need one or two - usually one person - who is obsessive', he says. 'And slightly unhinged.'

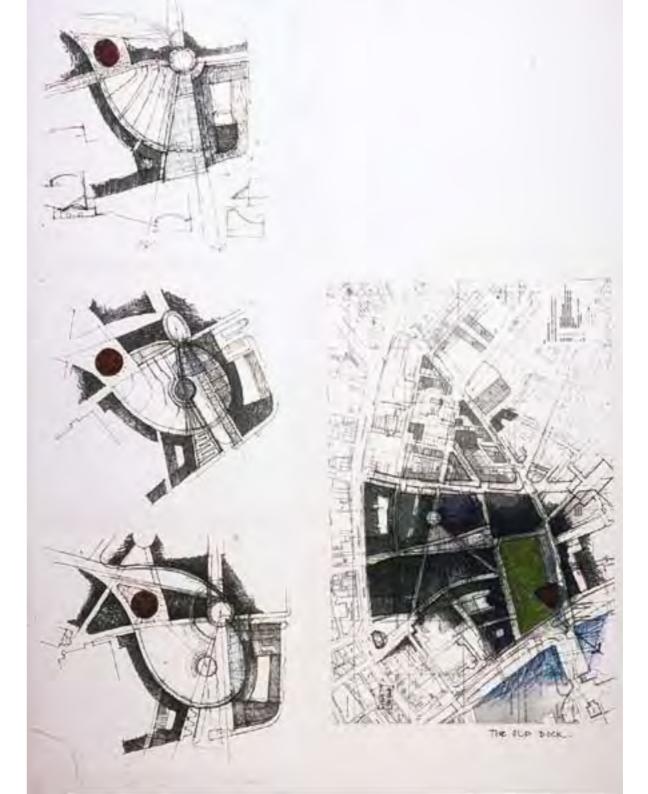


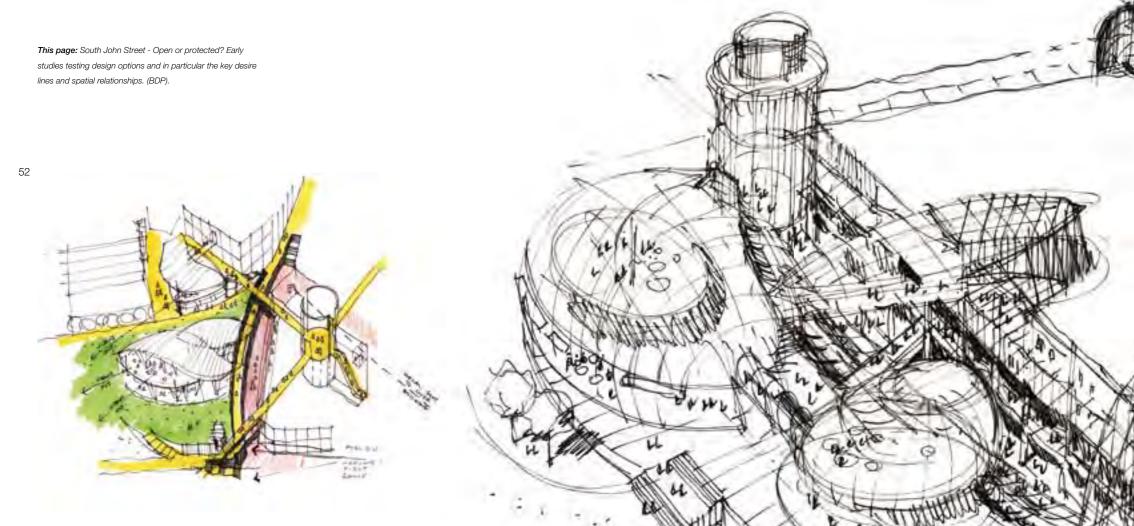
This page: Countless development studies were undertaken to explore the developing masterplan and, in particular, the connectivity between the emerging proposals and existing city context. (BDP).

### 50 This page and opposite:

Option studies for the park and surrounding streetscape. The first iterations of the masterplan accommodated a 'like for like' bus interchange to the west of Canning Place to replace the existing Paradise Street facilities, including full layover provision. (BDP).









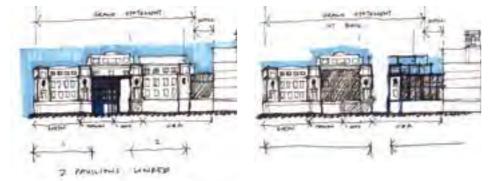


### 54 This page and opposite;

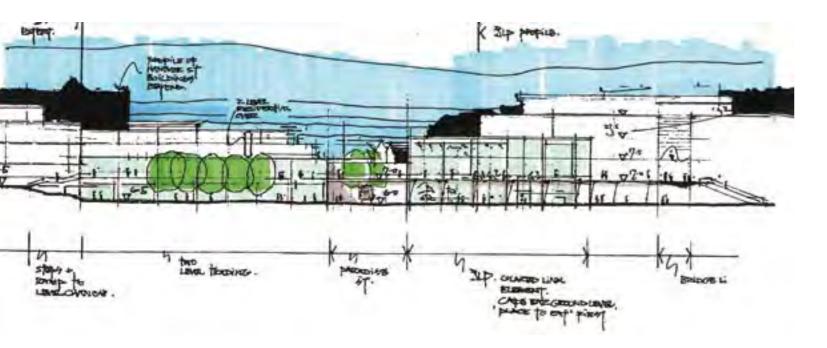
Emerging character – development sketches exploring design options including the Church Street / School Lane link. (BDP).

This page: Top; The old

Woolworths frontage on Church Street as a gateway to the eastern side of the PSDA. (BDP). **Bottom;** Massing study for South John Street and the anchor stores. (BDP).





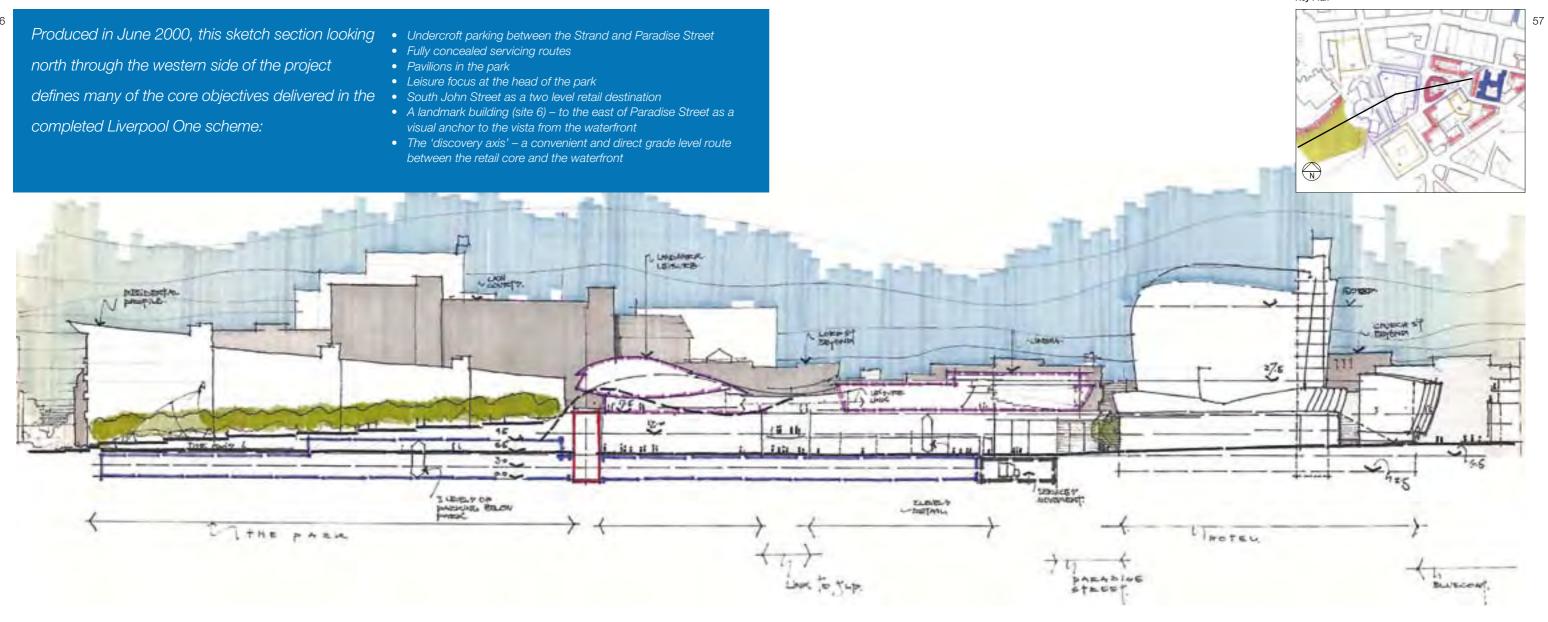






This page: Top; Early thoughts on the linkage through Bluecoat Triangle. Bottom; Paradise Street as a pedestrian and tram environment. (BDP).

- between the retail core and the waterfront







# 'Buildings in the city' Developed with Grosvenor as a simple block definition of the emerging masterplan, the 3D computer model proved enormously helpful.

Key landmark buildings including the Anglican Cathedral, Liver Buildings, Civic Buildings and St John's Tower were surveyed to ensure accurate positioning within the emerging streetscape and vistas.

> Right: One of several studies capturing the key vistas looking from both within and back into the PSDA site. This study capturing the view down College Lane towards the Liver Building, Bluecoat Chambers to the right. (BDP).







## planning strategy





62 Liverpool One's path to completion merits a closer look in terms of the sometimes fairly technical but crucial planning hurdles it had to overcome.

The project started life in 1999, entered the formal planning arena in 2001, and achieved its final discharge of conditions in autumn 2008 in time for Liverpool One's grand opening.

But during this period, notes Terry Davenport, the planning legislation context had moved on. Specifically, the most significant changes were the 2004 Planning and Compulsory Purchase Act, a new list of reserved matters, and new requirements for inclusion in outline planning applications.

Despite these changes, however, Davenport believes the planning approach adopted as part of the Liverpool One scheme has stood the test of time. BDP's strong, overarching masterplan actually included a similar level of information to what would be required to be submitted with outline planning applications today. In fact, the masterplan document could be seen in many ways as a precursor to the current Design and Access Statement requirements

It is also an approach - that is, having an overarching masterplan for a development site to set the context for future detailed development to evolve - that has set the tone for the next series of town and city centre

projects, such as in Sheffield and Bracknell. The masterplans in these cases can now. however, take the form of a Supplementary Planning Document (SPD) or a Design and Access Statement to support an outline planning permission.

The overarching principles employed allowed the plethora of architects designing the individual buildings to work to a common goal. The individual design briefs in the masterplan justified bulk, massing and uses that were acceptable to Liverpool City Council and provided a starting point for the detailed design of the sites moving forward. Although many of the individual sites were submitted as new 'slot-in' planning applications (as the detailed schemes lay outside the outline parameters set in the masterplan) the principle of the development and broad scale remained and allowed the planning applications to be dealt with quickly and without repetition of policy or environmental justification.

The formal planning application process, led throughout by Drivers Jonas, commenced in January 2001 with the submission of a hybrid planning application for the 42 acre site in Liverpool city centre. This planning application followed over two years of extensive consultation with the city council and key stakeholders on the proposals for

the Paradise Street Development Area (PSDA which later became Liverpool One).

A 'hybrid' planning application meant that detailed planning permission was being sought for five sites where sufficient detail was needed to assess the developments on the conservation area or listed building. Outline planning permission, with only details of siting and access provided, was sought for the remaining sites.

The hybrid planning application was submitted with extensive supporting information due to the size and complexity of the development site. One of the key documents was the PSDA masterplan produced by BDP. As we have seen, this was a critical document, as it set the scene for the whole development, including the concepts of linkages with the main retail area (MRA) and shopper-flows. The masterplan also included a significant amount of explanation and context, in addition to the floor schedules and indicative scale, massing and height for each site. The January 2001 hybrid application was also supported by a full Environmental Impact Assessment, including a socio-economic chapter and transport assessment.

Revisions were made to the scheme in October 2001 and an updated masterplan was produced and submitted with this

revised application.

But things were also changing in the background in terms of local legislature. During the consideration of the original planning application, Liverpool City Council was progressing its emerging planning policy framework by updating its Unitary Development Plan (UDP). However, the emerging UDP at the time made no mention of the PSDA scheme. In light of this and the threat of a challenge to the proposals - an objection was received from an alternative scheme in Walton - Liverpool City Council decided to delay the adoption of the UDP, allowing for the planning policy position to be strengthened in support of the Grosvenor scheme and giving more weight to the planning application.

Although this caused a delay, the final adopted UDP provided full support to the PSDA as a solution to enhance the city centre and extend the MRA. The specific policy also confirmed that a comprehensive approach was required to regenerate this part of the city centre. This approach lent weight to the Compulsory Purchase Order (CPO) process and provided a response to objectors who, although supportive of the scheme, felt that it did not require their site to be compulsorily acquired and that they could deliver an

element of the overall scheme on their site, whether for retail, residential or hotel use. The UDP was finally adopted and planning permission was granted for the PSDA in December 2002, including a signed Section 106 Agreement.

The CPO inquiry duly followed. But during that process further changes to the scheme were being developed, including alterations to the bus station and tram alignment to incorporate the proposed Merseytram scheme. A new application was required, mainly due to the change in the boundary of the overall development site and amendments to a number of the site boundaries and proposed land uses.

It was at this point that it was felt that further flexibility could be built into the scheme via allowing for a hotel north and hotel south option - either on Site 11 or Site 12, either side of the park. This second hybrid application was submitted, again with full supporting information, to Liverpool City Council in February 2004. Because much of the scheme remained unchanged, the authority was able to determine the application guickly, taking it to committee four months later. The Section 106 Agreement was signed shortly after and planning permission was issued on 9 July 2004. So, as of July 2004, recalls Davenport, the



team had a planning permission, a confirmed 63 CPO and a pressing deadline for a finished development. However, despite five years of work, the development could not commence just yet.

In November 2004 though, all of the final strands - essentially phasing and site-wide strategies - came together. Planning permission had been granted for Sites 10A, 17 and 13D. The development agreement had been signed, funding was in place and an agreement with the anchor stores had been reached. So, in a blaze of publicity, a JCB digger commenced the development with Cllr Mike Storey and the Duke of Westminster taking turns at its controls. The earth had moved.

From this point on, an agreed construction programme was put in place, with milestone dates set for getting the details submitted on all 35 sites to allow construction to commence. Grosvenor had made its decision that it wanted a number of different architects to work on the project, ranging from internationally acclaimed firms to more locally based teams. However, they would all be working to the approved BDP masterplan, which set the framework for the detailed design to be developed. BDP, as the overall masterplanners, continued as the executive architects on the majority of the project.

> West side retail opens

2008

Eastern side & Park opens

Grosvenor took the decision following the granting of planning permission in July 2004 that Drivers Jonas would stay involved as planning consultants to liaise with the concept architects as part of detailed design, to coordinate and submit all of the future planning submissions, and to act as a single point of contact for Liverpool City Council for all planning matters.

Coordination of so many architects and consultants was clearly going to be a complex matter.. So as part of the management of the planning process, regular planning updates and conditions updates were circulated to Grosvenor, its consultants, and Liverpool City Council to keep everyone in the loop. The planning update was submitted fortnightly to over 50 people between November 2004 and December 2008. It provided information on which planning submissions had been submitted and approved in the last two weeks, the current status of the planning submissions awaiting approval, and which planning submissions were being prepared. This planning update formed the basis of the planning discussions at the fortnightly Coordination Meetings.

A Conditions Update was also circulated to a similar mailing list on alternative weeks between January 2006 and October 2008. The purpose of this update was to summarise each of the 800 planning conditions across the main July 2004 planning consent and the subsequent 60-plus planning consents. It detailed what information had been submitted and approved in the previous two weeks and highlighted what information was still outstanding. This document proved invaluable to both Grosvenor and the council in submitting information pursuant to all of the planning conditions before the two phases of Liverpool One opened in 2008. No stone was being left unturned.

Crucially, however, people relationships remained key to the smooth running of the entire process. One of the most important and effective elements of ensuring that the planning process ran smoothly was the good relationship between Grosvenor, Drivers Jonas and the planning officers at Liverpool City Council - particularly with Mike Burchnall, Brian Boardman, Jenny Forshaw and Peter Jones. Both Burchnall and Forshaw were involved from the very beginning of the process when the council went out to tender for the selection of a development partner.

Davenport believes this consistency of personnel and knowledge across Grosvenor, the masterplan team, and Liverpool City Council proved invaluable in helping to deliver robust planning submissions and secure the various planning permissions across the site. 'This excellent relationship between developer and local planning authority is quite refreshing and in stark contrast to some experiences elsewhere in the UK', he says. Both parties sought the same end product - the delivery of a world class city centre for Liverpool - with the project planning team and planning officers speaking on a weekly, if not bi-weekly, basis to ensure that any number of planning submissions at a particular time were moving along well.

### The Planning Application

- 42 acres
- 22 sites
- 2.5 million ft<sup>2</sup> total space
- 1.4 million ft<sup>2</sup> retail space
- 230,000 ft<sup>2</sup> leisure space
- 25,000 ft<sup>2</sup> office space
- 2 hotels
- Over 500 residential units
- Relocated bus interchange
- 3000 parking spaces
- Public park

View of the 1:200 development model looking into the project from above the Albert Dock. (Model by Studioscope).



### **Lessons Learnt**

So, wonders Davenport, what if - in theory the team was to start the planning process all over again? What lessons have been learned?

Davenport believes BDP's experiences over the nine-year life of Liverpool One project have revealed that within any new planning process there are a number of key aspects required. The first is a strong masterplan. The second would be a parameter plan-based approach within that masterplan to allow flexibility for design development, possibly providing a footprint area, rather than precise boundary. On reflection, Davenport believes this might have reduced the number of sites having to be submitted as new 'slot-in' planning applications as part of the PSDA. Thirdly, satisfying the minimum information for outline applications at the time was a major consideration. Going forward under current planning requirements, this is still very much the case, with a thorough and robust masterplan key to underpinning the outline process. Flexibility, as we have seen, was also a major component, and in terms of planning this was essentially including as much flexibility with regard to conditions as possible. This could allow changes in the design of buildings to be dealt with via conditions rather than, in the worst cases, the need for a new planning consent. Finally, and fundamentally, there was the human factor that stitches all this together – the forging of a good relationship with the local planning authority at all levels, each with a single common goal emphasised in its very name: Liverpool One.

This page: Top; A 'proposal' for a city airport at the Pier Head. The Evening Express, 1934. (LCC). Bottom left; Towers and terraces overlooking the

Strand and Paradise Street South Castle Street area and a new six and a half acre 1965, with the Victoria park. Paradise Street Plan, Monument to the right. (LCC). 1965. (LCC). Bottom right; Sketch of proposed Civic Centre in


Opposite page: Top; Shankland's vision with the Three Graces just visible in the top right corner. Parallels with PSDA are evident. 1965. (LCC).

Bottom left; Sketch of 1965. (Copy LCC). proposed Civic Centre in South Castle Street area.

1965. (LCC). Top right; Graphic illustration (LCC). of the Paradise Street plan.

It was to be a brave, visionary design led

Bottom right; Sketch proposal for a covered arcade along Bold Street. 1965.



Post War Vision Graeme Shankland was a leading British post-war architect.

The Liverpool City Centre Plan (1965) was a city wide strategy produced by the City planning department in parallel with Graeme Shankland (Shankland Cox Associates). The plan was to provide a progressive solution for reshaping the city's central area and a template for control of development, guidance on standards, public awareness and • Creating more public space consultation of planning the city centre.

plan for one of the country's foremost citys; a plan that would be used to provide a positive and inspirational model for others to follow. Indeed it is revealing to find that some of the recommendations and strategies from the plan include;


- Encouraging a return to city centre living
- Promoting cultural developments
- Permeability to the riverside
- Increasing pedestrianisation

Some 45 years later, elements of that vision have finally been delivered.

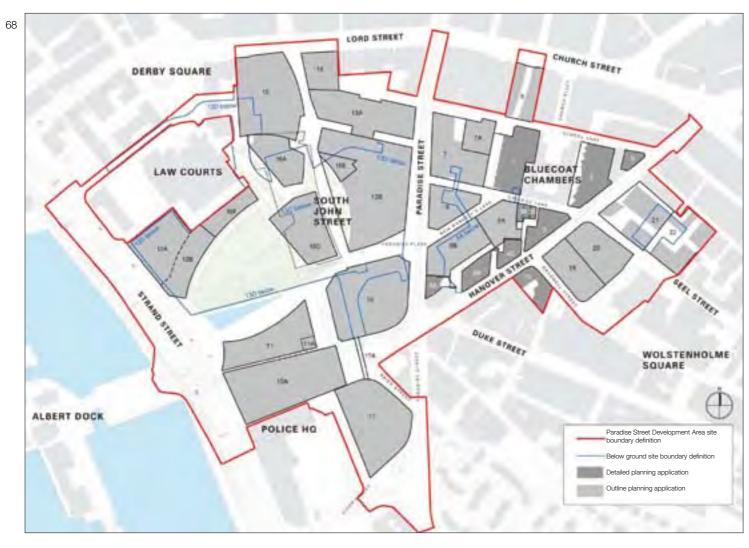








Masterplan drawing depicting the 22 individual sites. The buildings in the darker grey were submitted as detailed applications with the remainder of the sites submitted as outline under the hybrid application. (BDP).



 A
 Anchor Units

 B
 Single-level Unit Shopping

 C
 Matisfield Unit Shopping (Single Level)

 E
 Upper Level Unit Shopping (Single Level)

 F
 Read-ordinal

 G
 MSU

 H
 AnditaryUpper Level Cocupancy/Office

 L
 Leisure Bernent

 M
 Hotel

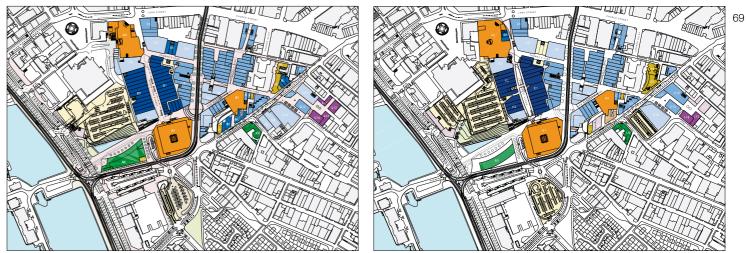
 N
 Landscaped Space

 P
 Specially Neter Material Material Upper and High Level

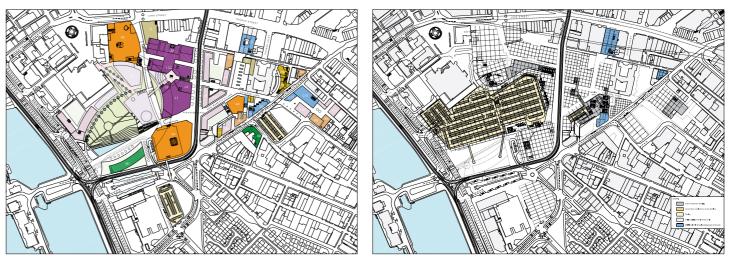
 Q
 Central Facilities

 Park
 Car Park

 Andror Stree Leading Dock / Goode Hendling



Plan at Grade Level



Plan at High Level

The key masterplan layouts submitted with the final planning application. The blue tones indicate different types of retail activity with a wide range of uses integrated. (BDP).

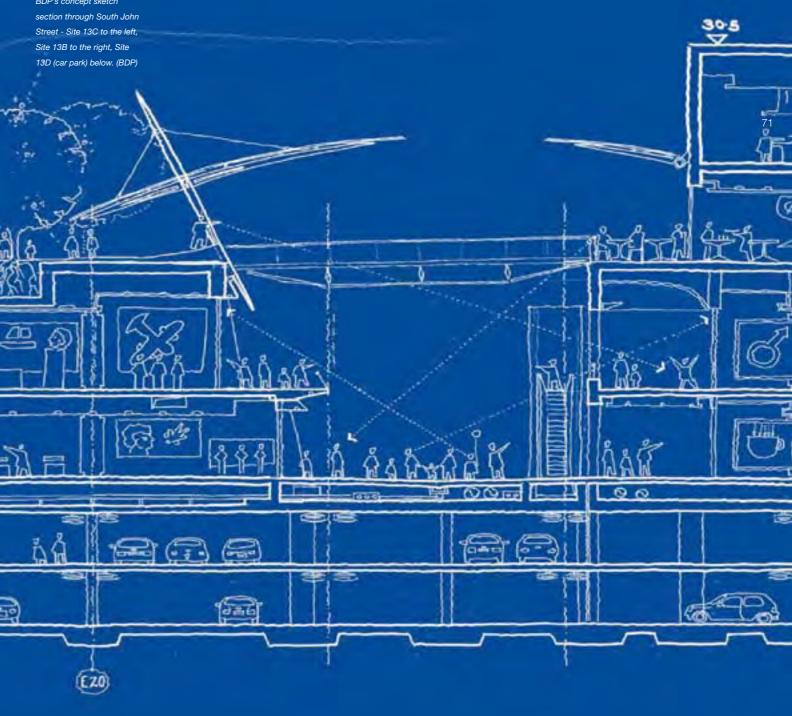
Plan at Upper Level

Plan at Upper Basement Level

# concept designs

BDP's concept sketch





72 The Liverpool One project is extraordinary in the way it has harnessed creativity from a number of separate sources, forging a new and sizeable piece of city in what many observers believe is an exemplary - albeit hugely complex - process. Happily, the whole is proving to be even greater than the considerable sum of its parts.

Essentially, as we have seen, a robust masterplan was created by BDP which allowed it and other architects to design individual buildings, coming together for workshop sessions and extensive consultation with key stakeholders such as CABE and English Heritage along the way. As defined by the hybrid masterplan approach, the majority of the buildings went to outline planning; the sites around the listed Bluecoat Chambers in the Ropewalks area took a different approach. with the architects responsible for the individual buildings there, including BDP, taking their schemes to detailed design. But although over 20 different architects have contributed to the overall project, Liverpool One avoids being an 'architectural zoo'. Rather, the methods adopted have fostered creativity and coordinated different 'voices' to be heard - just like any other urban setting has accrued over the vears.

Howarth Tompkins, for example, was brought on board to design two buildings on three sites - formally known as sites 7, 3, 3A and B. Site 7 fronts onto Paradise Street and occupies the end of an urban block, which the practice responded to with a large blue-brick building of four storeys of residential above two of retail, featuring a blue metallic grid. A slab block opens up into a courtyard along a side

street, connecting with the back of an arcade which runs down Peter's Lane. The architect's other building is a much smaller affair - three storeys on Hanover Street which, as it turns the corner down College Lane, sets back with a series of roof-like terraces which respect the scale of Bluecoat Chambers.

Howarth Tompkins was on the project from the very early days. Practice partner Graham Howarth recalls the process of selection as being a very informal series of interviews where developer Grosvenor looked at architects which could show experience of working in dense urban contexts. 'There was a lot of very strong contextual work that was needed in terms of fitting in with the scale and the grain of the existing architecture', he says. From then on it was a case of Grosvenor and BDP feeling which practice would be most suited to which site. Page and Park was selected to design the BBC Radio building, again abutting the Bluecoat building, which had a very specific, technical end user requirement. Brock Carmichael worked to its strengths with a residential conversion and BDP developed the adjacent hotel design. Howarth Tompkins wrote to Grosvenor's Rod Holmes to say that, actually, it guite fancied the look of Site 3. Following an initial period with Allford Hall Monaghan Morris, Jeremy Dixon came in to work on Site 1, designing an arcade that was not part of the masterplan at the time. 'That again was part of the way of different architects being able to bring different things to the mix', says Howarth. 'It was guite an enlightened way of working'.

Design workshops followed. Initially, these were held In BDP's Liverpool office

prior to Grosvenor acquiring its Lord Street base, 'They were with Terry Davenport and Rod Holmes, who are very hands-on', says Howarth, 'We just bounced ideas around and we had a series of workshops with all the architects who were working opposite us, particularly Page and Park, because they were immediately opposite us on the street. We worked on a collective model together so we'd bring our building, they'd bring their building, and we'd put them in a sort of common site plan and look at how the conversations between the buildings might work. That led to Page and Park's building - they introduced a curve like an arc in the back of the building.' The scheme, which houses the BBC and the Religious Society of Friends, steps down to the Bluecoat Chambers, with the curve forming an echo of the Bluecoat building itself. David Page takes up the story: 'Bluecoat is a diminutive two-and-a-half storey building surrounded by big existing buildings and potentially even bigger new neighbours. It was all about a kind of homage.

Page and Park worked with The Friends and the BBC as two separate components, observing in the Bluecoat's geometry the bowwindowed curve of the courtyard and College Lane, whose geometry is set out by the centre point of the courtyard on the other side. 'So it was kind of like one courtyard sets up another courtyard and its geometry. Likewise, we then introduced a concave curve to our courtyard terrace, generated from the centre point of the dome of the Bluecoat building.'

Page describes his building as having two distinct characters - an open, nondefensive aspect for the BBC which led

the architect to explore the terrace form, like a conservatory wrapping round onto Hanover Street, merged with the Friends' more defensive, quieter view, rendering the terraces more solid and brick-like as they extend towards the Friends' building. The BBC element includes three studios, an open theatre and ground floor shop. On the front of the Bluecoat building is an evocation of the wing of a phoenix, and that is how Page conceived the building - as a feathered wing or protective, nurturing wrapping around the setting of the Bluecoat.

These are just two examples of the many practices involved in the site. Wilkinson Evre designed the bus interchange as one of the first schemes to be built at Liverpool One and an elegant pedestrian bridge to the car park, plus, incidentally, the Arena project on the waterfront, while Pelli Clarke Pelli Architects had design input into the park and designed the 22-storey mixed use tower building on the waterfront. Besides BDP, there were many others to coordinate - Ainsley Gomman, which designed the Friend's Meeting House (fit out), Allies and Morrison; Austin: Smith-Lord, BDP's own offices in Glasgow, Liverpool and London, CZWG, FAT, Glenn Howells, Greig & Stephenson, Gross Max, which designed the water feature. Groupe 6. Hawkins Brown, Marks Barfield, Michael Squire & Partners/Aedas, Stephenson Bell, Owen Ellis Partnership and Studio Three, All in all, it was a maior team effort.

Both Page and Howarth commend the masterplan process and the sense that Liverpool was - and is - a place on the move. 'There was a palpable sense that the city was going to change dramatically with this

development, and everybody wanted to really make sure that it got off on the right foot'. remembers Howarth. 'It was almost open book working that Grosvenor instigated, particularly with Rod. He's an amazing catalyst in all of this. He puts in a lot of energy and has a really good way of communicating the way that the design process works.'

Effective communication with community groups and stakeholders was also a major part of this process, with locals who were going to be immediately affected by some of the Ropewalks works, such as the Quakers. The architects also received a lot of feedback from planners. 'It was very noticeable that design officers were available to talk to us about the design - they were very keen to make sure that they facilitated the process."

Plenary sessions with the design team. Page agrees. 'I think BDP has played For many, this approach is a new but

masterplan team, various site architects and all the interested parties such as English Heritage, design panel advisors and planning officers contributed to a 'pro-active' and 'dynamic' process, added Howarth. 'It was really just a case of realising that the scheme was important - it was going to kick-start a lot of regeneration, and I think Grosvenor and BDP did have this vision. They had an understanding of the scale of it. I think they were very fresh in terms of their approach.' a remarkable role', he says. 'Working with Terry Davenport and his colleagues was a very open, creative process that's the sort of thing you should do on any ideas on any urban site. effective way of building large chunks of city - a similar story to that at Brindley Place in Birmingham and with developer Argent at the

King's Cross development to come. But for Page this was remarkable in terms of its scale and the 'amazing' way such a 'brave' decision was carried out. 'It is very impressive, bringing all these different designers together', he says. 'I think they were all motivated by this sense of creating a distinctive place.'

And for some, this process replaces a void left by the traditional role of the planner as they become more overworked. 'For a city centre scheme of this sort of size it's a fantastic way of working because it means that you get the diversity but you also get the overview and the vision of the masterplanners and client', says Howarth.

The process also meant that where calm buildings were required, appropriate architects were selected, while design competitions were held for the larger, more prominent buildings such as the department stores.

John McAslan was selected to design the John Lewis building and Allies and Morrison for site 13B, the largest block in the Paradise Street project. Bordering four streets at ground level - Paradise Street, Paradise Place. South John Street and Thomas's Lane, it is surrounded by other new buildings including the two anchor stores - John Lewis and Debenhams - and a multi-screen cinema. The building contains 45 retail units and 16 cafes / bars / restaurants, as well as the entrance to the multi-screen cinema, all linking through to the park and retail 'street' below and featuring that distinctive 'zig-zag' stair. Glenn Howells competed in, and won, a competition to design a scheme for the island Site 6.

Ultimately, the concept designs come together to form a unified whole, enhanced by One of many sketch plans testing design options to inform the buildings' briefs -Site 13B. (BDP).

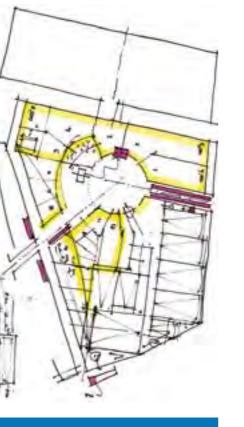
74 BDP's high quality public realm and lighting design throughout. Howarth believes that in the Bluecoat triangle, where his practice completed his buildings, there are very different conditions to those in play on the other side of Paradise Street, with its largerscale retail buildings. But there is a very strong transition between the two. Page agrees, but does not see a problem in having different characters anyway - great cities have changes in character across their urban fabric, and his firm's BBC building is a case in point where it has been modified between different scales. Moreover, the project focused on a number of different quarters - informal Hanover Street, busy, prime shopping Peter's Lane, city boulevard-like Paradise Street, vibrant South John Street and the varied Pool and park, each with its own different character and ambience. 'I think the ability to embrace a range of concepts for different areas of the city within one development is an astonishing act of imagination', says Page.

So what of Liverpool One as a whole? How has the masterplan performed? For Howarth it has been 'hugely successful'. 'It will be a fantastic honey-pot for the whole area', he says. Where there was once a sea of cheap 60s hotels and other sundry buildings, the new landscape is one of a regenerated area stitched into the urban fabric, amongst an array of fine existing buildings.

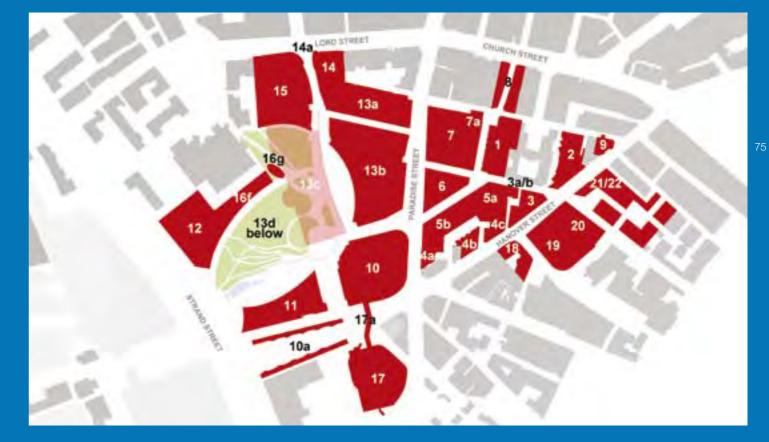
What has been built is remarkably faithful to the original masterplan visuals, with vistas revealing views of the Liver Building and the impressive diversity of architecture from the corner of Hanover Street looking down College Lane.

For Page the only mystery is why Liverpool has not quite embraced the project as an integral part of its year of culture celebrations. 'It's really a model of performance and I actually see this is about the art of city building', he says. 'It is a story that should be told of the true legacy of the European City of Culture - which is not the museums and stuff like that but this whole, decent city we have built.'

The following pages capture a variety of concept images from across the project's 22 sites. The emerging designs were reviewed at the weekly workshops held over a 4-year period. These were led by Grosvenor and the masterplan team and attended by a wide cross section of people from the city, the planning team, the construction team, lighting and landscape teams and key consultees as appropriate. Regular wider workshops were also arranged to engage a number of the concept teams together and coordinate specific inter site relationships.



BDPs masterplan role on Liverpool One extended well beyond the normal remit. The brief for each site was comprehensively tested, particularly for the buildings surrounding the park, where design and technical interfaces were complex.



The following pages capture a variety of concept images from across the project's 22 sites. The emerging designs were reviewed at the weekly workshops held over a four year period. These were led by Grosvenor and the masterplan team and attended by a wide cross section of people

from the city, the planning team, the construction team, lighting and landscape teams and key consultees as appropriate. Regular wider workshops were also arranged to engage a number of the concept teams together and coordinate specific inter site relationships.



Site 1 Architect: Dixon Jones



This page: Site 1; This is a building that sets the scale and character of Peter's Lane and forms a public space at each end. It is not a high building due to its relationship with the Bluecoat Chambers. Its visual interest is in the subtlety of its form and detailing and through the manner in which the rhythm of the double height shop front is achieved. The architect for this site has responded to the brief by creating an arcade along Peter's Lane that ties together sites 7, 7a and 1 and is asymmetrical in section to deflect light down into the shopping environment.

Opposite page: Site 2; Site 2 is located between School Lane and Hanover Street adjacent to Abney Buildings. The building reconciles the differences of scale between the relatively low Bluecoat Chambers and the tall Abney Buildings and with a new connecting space complements the fine grain and atmosphere that currently exists. The architect created a semi-circular form focusing on the Bluecoat Chambers with the resulting building stepping back from the listed building on the west. The site 2 building forms a strong edge to Hanover Street on the east and brings the scale of the street down from the Abney Buildings.





Site 2 Architect: Page \ Park











Site 3 & 3a/b Architect: Haworth Tompkins



Site 3 & 3a/b; Located on the corner of College Lane/Hanover Street, the site presents a prominent corner, visible especially from the north and east.

There is scope to emphasise this through the continuation of scale of the adjacent Stanley Buildings, although the massing on College Lane needs to respect the single storey rear of the Bluecoat Chambers and the height and width of the two listed Merchants' Warehouses on College Lane. The site is extended to the west of these warehouses to further enable sensitive treatments in this area. The architect has responded to these issues and, in addition, has created a pedestrian link running from College Lane to Hanover Street, revealing the rear of the listed warehouses. This forms a continuation of the new pedestrian linkage created on site 2.



Site 4a, b & c Architect: Brock Carmichael Architects









 Site 4a, b & c; Through the retention of the existing buildings
 79

 and sensitive new infill proposals, the continuity of scale of
 50

 buildings in Hanover Street is maintained and a sympathetic
 79

 refurbishment of the buildings on Paradise Street achieved. The
 76

 architect's response to these sites has been considered and
 76

 in keeping with the context of the development, including well
 79

 mannered facades along Hanover Street and carefully designed
 79

 side elevations.
 79







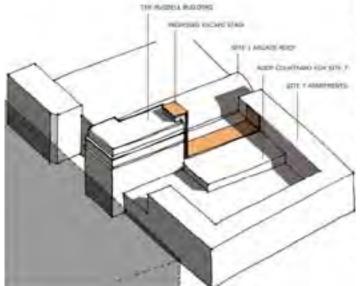
Site 6 Architect: Glenn Howells Architects







Site 7 & 7a Architect: Haworth Tompkins with Brock Carmichael Architects










Site 8 Architect: Greig & Stephenson



Opposite page: Site 7 & 7a; A large island block between Paradise Street and College Lane also fronting Peter's Lane and School Lane with the existing Russell Building (Site 7a).

With a long elevation onto Paradise Street, the architect has reduced the building scale by introducing a rhythm of structure and fenestration expressed through the brickwork.

A mixed use residential and retail building, the retail units front onto Paradise Street with access from College Lane to four residential levels plus a creche facility above. The roof of the retail elements forms a private terrace for use by the residents.

This page: Site 8; Conversion of an existing pair of large retail stores fronting Church Street into one destination store and the creation of a double height arcade with shop units breaking through to Peter's Lane at the rear.

The new connection, sympathetic to the strong symmetry of the Church Street façade, provides key permeability into Liverpool One and reinforces the public square at the entrance to Peter's Lane Arcade. The unusual section of the original building has been used to capture an excellent quality of daylight with 'Keys Court'.





Site 9 Architect: CZWG Architects





**Site 9;** This is one of the first Liverpool One buildings to be delivered and perhaps the building that has courted most debate. Referred to as the Bling Bling building, the architect responded pragmatically to difficult site constraints although with obvious design intent and flair.

Situated on the corner of School Lane and Hanover Street, it is an important approach to the north eastern corner of Liverpool One. An infill corner site, the architect had to respect existing rights of light from adjacent buildings and successfully reconstruct the urban fabric.





Site 10 Architect: John McAslan + Partners





## Top: Site 10;

One of two anchor stores within PSDA, this building is located on the corner of Canning Place and Paradise Street. The building responds to its pivotal position with important frontages on all four sides. The form and massing addresses the Ropewalks and Hanover Street Quarter to the south east, Paradise Street, Canning Place and the transport interchange to the west and the grand setting of the park to the north. The grid of the building is aligned with the edge of the old Canning Dock and the western elevation cantilevers out to add protection. The elipse of the park slices through the corner of the building and is expressed on the roof in the form of a canopy. The roof is also set back to frame views across to the Cathedral from Chavasse Park.

85

(For Site 10a see illustration on page 95, Wilkinson Eyre)



Site 11 Architect: Squire and Partners





Site 12 Architect: Pelli Clarke Pelli Architects







Site 12; Situated on the north west corner of Chavasse Park 87 along Strand Street, a seventeen storey building providing a significant landmark onto the waterfront.

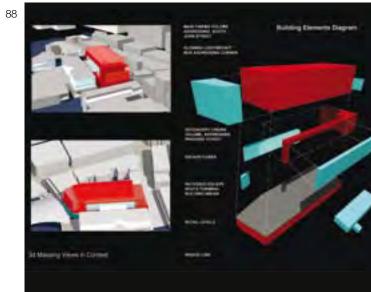
The striking building form with its canted prow responds directly to both the Strand and Chavasse Park. Along the Strand it imposes a scale synonymous with the waterfront and to Chavasse Park, its geometry reflects a curve that is part of the grand ellipse within the masterplan.

It also steps down to the east merging with the landform within Chavasse Park and ultimately the reduced scale of South John Street.

A car park structure is incorporated beneath and to the rear of the building. Modern apartments are created with balconies helping to create a safe environment by overlooking the park.



Site 13a Architect: BDP





Site 13a; The elevational concept for the building has evolved to express the retail base and the large scale form of the cinema above through the introduction of different materials. The base of the building is articulated in large scale terracotta planks, with extruded terracotta corner details to the expressed columns and pilasters. Contextually there are a number of fine terracotta buildings in the city, not least of which is No. 12 Hanover Street by Edmund Kirby, which forms a visual stop to the south end of Paradise Street.

The 'plinth line' continues through the service yard elevation, albeit carried through a more robust masonry material. Large scale, triple height shopfronts open onto Paradise Street and South John Street offering dramatic views into the stores.



Site 13b Architect: Allies and Morrison









Site 13b; Of all the city blocks, this one is a landmark building 89 of considerable scale. It is significant and expressive as it underpins and aligns the overall street character with the masterplan objectives. This urban block occupies not only the heart of the Liverpool One scheme but also provides the fundamental link between the east and west sides of Liverpool One as defined by Paradise Street.

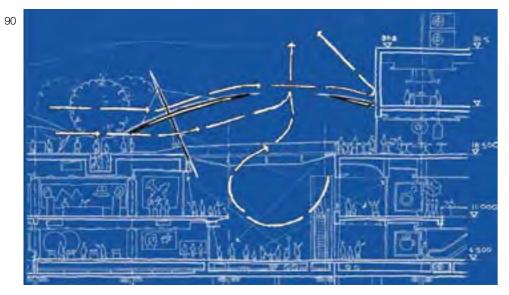
The building's elevation along Paradise Street and indeed Paradise Place extends the formal scale and influence of the Church Street/Lord Street facades.

Along the western side of the block, the elevation creates a formal two level colonnade providing a protected route to the street. The south west corner of the restaurant terrace is cut away to reveal the critical vista from the head of Chavasse Park to the Anglican Cathedral.





Site 13c Architect: BDP





Site 13c; The foundations to this building have been cut into the red sandstone rock that formed the original rock outcrop on which Liverpool castle was built over 800 years ago.

Elements of the building have been cut from this material and are used in a traditional though modern way with the 'red wall' forming the main part of the façade at grade level manifesting itself at each end of the building as stone 'bookends' to South John Street.'

Its main façade forms the western side of South John Street and accommodates two separate levels of shopping. It provides the backdrop to a key pedestrian circulation route connecting Lord Street at one end and Paradise Place at the other. This circulation works on two levels and naturally exploits differences in level across the site to provide a space in which to promenade both within the street and on upper terraces. Its roof is Chavasse Park, including trees, planting, soils and grass which gradually reduces in height to meet The Strand on its western side.

Behind and beneath it lies the subterranean multi-storey car park and, crucially, a vast array of mechanical and electrical services equipment (13d site).

Its southern side, facing the Hilton Hotel, accommodates Sugar House Steps and the bespoke terraces which accommodate the various cafés and restaurants.

At the upper level, bridges link to the various shops and restaurants on the opposite site 13b in a dynamic way. Within the theatre of this street there are clear dramatic views that visually connect each level and evoke an awareness of the presence of the park above. The canopy forms a sheltered loggia affording views both deep into the scheme and out to the Wirral across the Albert Dock.



Site 14 Architect: BDP



Site 14; Positioned opposite Debenhams, again with BDP as 91 architect and including a Marks Barfield designed façade to the South John Street corner, the appearance of this building continues the same sympathetic scale and provides the mechanism to turn the corner from South John Street onto Lord Street. The differences in rhythm and proportion between the two streets are absorbed within the form of the building. Together with the eye catching facade the building visually anchors the corner providing the gateway to Liverpool One from Lord Street and the adjacent business district.







Site 15 Architect: Groupe 6 with BDP

92





Site 15; Designed by Groupe 6, BDP's French associate,

Site 15 accommodates the new Debenhams store and as

a building performs several important roles; In urban terms,

it is fundamentally a landmark element of the scheme being

and anchoring a key corner of the site at the junction of Lord

Street and South John Street. For the pedestrian, the building

provides both visual and movement links between the park and

Groupe 6 has responded architecturally by creating a bold

various street levels, particularly South John Street, offering

welcome familiarity and orientation for the public/consumer.

and animated building. The mass of this very large building is

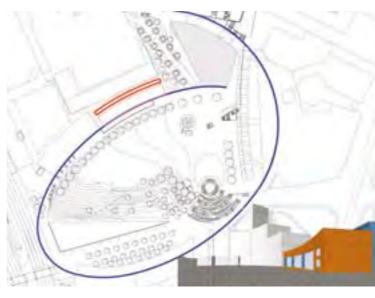
not overpowering and has been carefully masked by designing

the elevations with a scale and presence compatible with existing public buildings and surrounding streetscape.

visible outside Liverpool One from the existing city centre

Site 16f Architect: BDP





Site 16f; Sitting adjacent to the Law Courts, this BDP design 93 ensures a clarity of form which both reinforces the edge and extends the geometry of the park.

This building is more of a perimeter block rather than pavilion and, adjacent to site 16g, it's curved form is a substantial counterpoint to its neighbour's distinctive folds. The design successfully responds to the park and the masterplan geometry helping to transform the architectural scale to the dominant site 12 tower.

Its composition ensures key vistas out to the docks and the park are preserved. Technically, it also provides vital infrastructure to the park, acting to conceal both the ventilation intake and exhaust from the 2000 car parking spaces below.







Site 16g Architect: Studio Three



Site 16g; Located along the path leading from Derby Square into Chavasse Park and overlooked by both the Law Courts and the Debenhams building, this small but jewel-like building typifies the concept of 'pavilion in the park'.

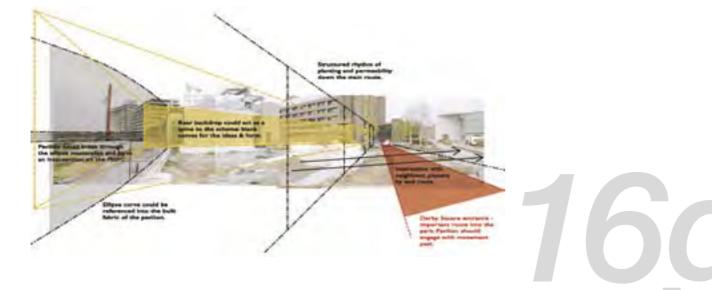
Designed by Studio Three Architects the distinctive and dynamic architecture responds to a very prescriptive brief that includes enhancing views into the park, across to adjacent buildings and to the wider cityscape. The subtle combination of internal and external space works well to create a place of familiarity, even intimacy.



Sites 17 / 17a / 10a Architect: Wilkinson Eyre.Architects







Site 17. (left): The new Liver Street car park, including a taxi 95 rank and bus layover, between Canning Place, Park Lane and Price Street not only provides excellent facilities right in the heart of the city centre, but is an important and imposing building marking a southern gateway to Liverpool One. Architect Wilkinson Eyre has created a successful and striking design which responds to several important approaches, most significantly the north west corner facing the park and the adjacent bus station.

Site 17a. (bottom right): This remarkable single span bridge links the car park with the 2nd floor of John Lewis. A sense of drama unfolds (literally) on crossing, as the bridge reveals stunning views to both the waterfront and the city skyline. Site 10a - Bus interchange. (bottom left): Within Canning Place between site 11 and the existing Police Headquarters. Twin 5 bay bus stands to the north and south of the space define the vehicular movement and provide enclosed passenger protection. They form simple uncluttered linear forms reinforcing the geometry of the space and, in particular, its relationship to site 11. Space for a future tram system is accommodated.





## Site 18 Architect: Leach Rhodes Walker

96 Site 18; This building will restore the continuity of the Hanover Street frontage and provide a complementary scale to the adjacent Gostins building. The scale of the building reduces along the Gradwell Street frontage. The corner of Hanover Street and Gradwell Street to be emphasised, possibly with the location of the building entrance and vertical circulation. The brief for this building recognises the flanking wall of Gostins and envisages a courtyard space providing a dynamic atrium for the hotel.

To the rear at Campbell Street the scale is further influenced by Gostins and an adjacent warehouse structure in Gradwell Street itself. This side is the point for servicing into the rear of the hotel. The materiality of the building is very much of the Hanover Street quarter with the influence of the warmer brick palette being appropriate to its setting.





Site 19/20 Architect: Austin-Smith:Lord



 Site 19/20; The combination
 97

 of a multi-storey car - and
 97

 retail destination has been
 100

 thoughtfully delivered by
 100

 Austin-Smith:Lord in this
 100

 pragmatic approach to a large
 100

 urban block.
 100

Located along Hanover Street and within the Duke Street Conservation Area, this building restores the large building scale of the street but also reduces its elevational treatment by a series of smaller distinct architectural elements and treatments including retail frontage to the ground floor of Hanover Street and School Lane.

## the park

6

Looking onto the World Heritage setting - An evening view along Thomas Steers Way towards the Albert Dock with the impressive Sugar House steps in the foreground. This dramatically captures the relationship between the city's waterfront heritage and the Liverpool One development. The line of the fountain marks the northern edge of the Old Dock.



100 The park is the green heart of Liverpool One, serving as a central focus in which people can mix and gather, eat and drink, or simply orientate themselves along key sightlines down to the river or into other parts of the site or city. As such a crucial node, therefore, it was critical to get the feel of this space just right.

An understanding of the park's history and context is important in establishing its significance. Davenport sets the scene: 'Liverpool is blessed with many outstanding parks, providing a necklace of green public space encircling its suburbs. But within the city centre itself, due to the sheer intensity of the maritime-led expansion, few exist. Apart from Chavasse Park, only the pier head and St George's Gardens in the heart of the city provide green open space, and both are quite formal and generally underused."

Chavasse Park, as emphasised by the dramatic wartime images, emerged following the bombing and, although simply grassed and ill-defined, it became an important asset to the city. In addition, the naming of the park - after Noel Godfrey Chavasse, one of only three people to be awarded the Victoria Cross twice - gave it even greater significance.

'As the BDP team developed the initial competition proposals, the park in its pivotal location evolved as a natural heartspace not just for the project but for the city centre', says Davenport. 'We had many workshops in the early stages, not least with Mike Storey, who was always quizzing us on the status of the park and its relative size - to the nearest square metre - compared to the post-war Chavasse Park. Although the new masterplan area was broadly compatible, it was difficult at the time to illustrate the sheer quality of the space that was emerging."

Grosvenor director Rod Holmes relates how the Pelli Clarke Pelli (PCP) team had stood out at various presentations with its early thoughts on how the site as a whole could develop. Looking back, he is particularly keen on the ellipse form the team devised as a viable shape for the park with which to draw out the potential in the rest of the area. That was Pelli's resolution to the problem of a number of urban grids meeting at this kink in the alignment of the Mersey. 'It does seem to work very well, and people feel very comfortable in it', Holmes says.

Urban design consultant Trevor Skempton also heaps praise on elements of the park, such as the semi-circular staircase and Sugar House Steps, which he believes help it form an ensemble. It is also a testament, he believes, to the sort of scale of project Pelli is used to working at. 'It has a confidence that gives that central part of the scheme a little bit of credibility', he says.

But before the plaudits continue it is perhaps worthwhile looking back on the genesis of the park and surrounding landscape features to acknowledge the pivotal role it plays in the whole Liverpool One development, and how that emerged.

PCP's ideas ultimately won out as the most analytical and extensive of the three competing teams. And this was what led to the practice winning through to receive a commission to work on the Site 12 building and the park.

Bill Butler of Pelli Clarke Pelli takes up the story: 'The initial BDP masterplan for that edge of Chavasse Park had very good, strong underpinning in terms of connections'. In particular, Butler lists South John Street as it descended south, the concave and straight side, and the two-level shopping street that worked well in terms of accessibility and permeability back into the city. 'The 'Discovery Axis' as it extended east-west towards the Albert Dock was also in place and was also a very good, strong idea about how to connect the city out to the river's edge', says Butler. The edges were being defined by buildings along Paradise Street, alongside the concept of two anchor retail stores either end of South John Street - Debenhams to the north and then John Lewis to the south.

In those early iterations of the masterplan, on the southern edge of the park, says Butler, was one extremely large building - a combination of retail anchor and, adjacent to it at the lower and upper level, the bus terminal. An elliptical hotel sat on the Strand, while at the head of the park at its upper level was a concave building that had the Winter Garden Pavilion in the centre. 'But each of the buildings was ever so slightly different', says Butler. 'Now, all that we did was begin to propose a stronger, dominant figure for the park that would allow the buildings to find the edges in concert and begin to unite them all, so that, once designed by a different architect, they would hold together and create a dominant form for the public space.'

This proved to be a key move. It was some time after this early work on the park and how it would meld with the emerging masterplan that Butler returned to Liverpool and made a presentation at the Albert Dock alongside Cesar Pelli and Fred Clarke from the practice. Changes began to happen guickly now. The bus station was moved further south, outside of the park and, to answer a growing interest in how this area would connect with surrounding districts, the team began looking at a radial hub with a very strong focus, the elliptical centre, with streets extending out in other directions to tie into them. 'We spent quite a lot of time strengthening the axis just east of the Law Courts so that could then extend the focus on the cathedral', says Butler. 'We created a cross-access, north-south, adjacent to the multi-storey car park that was ultimately done by Wilkinson Eyre, and pulling that in began to separate that southern building. Instead of a large mega-structure, it was broken into two distinct blocks.'

Thus, John Lewis emerged as a stand alone retail building with a hotel at Site 11, closer to the Mersey but with longer extension so it became a linear building and more wall-like in its enclosure of the park. PCP also took the building destined for Site 12, a residential scheme called 12 Park West. 'We began to look at it as an L-shaped block that held the ellipse to the north but then, as it wrapped in, it turned to create a wall in the Strand building.'

Thus that building emerged as a strong anchor to this corner of the park site, the aim being to complete the ellipse but be lower than the Law Courts and yet still provide some degree of public activity and function, such as allowing for pedestrians walking along that upper realm. Ultimately the building's distinctive, tapering design would also encourage circulation up from the Strand. The ellipse meanwhile, would, so the

thinking went, connect all of the different

access points and modes of circulation both vehicular and pedestrian - and the plan evolved so that all pedestrian uses were retained within it. The ellipse would also complement what Butler calls the 'slightly romantic, slightly organic sense of origin' of this part of the site and would also serve to frame and create a 'portal', collecting views out to the river and 'announcing' the project from the Strand and waterfront.

It was important that the park space would be an active one, with restaurants and cafés at Strand level and BDP's own restaurant building at the upper level of the park. Another alteration to the original masterplan was that the sweep of the arc extended further north to include Debenhams. Indeed, the complexity of the level changes involved across the whole of the park is considerable. 'The ellipse continued to become the uppermost floor of the retail building done by Allies and Morrison', adds Butler. 'By doing that, it created a leisure terrace on the upper level that visually spans the canyon of South John Street but feels as though it is the same level as the upper level of the park.'

In parallel with the emerging masterplan, BDP was already engaged in the early concept work for the park infrastructure, the 2000space car park and service areas below. These extend the full width between Strand Street and Paradise Street supporting, literally, the park, South John Street and the main leisure building beyond. 'This was one of the most challenging areas for the masterplan team', Davenport recalls. 'Many hours were spent refining and further refining the emerging geometry and exploring ways of minimising the impact of

the support areas on the park environment. 'That was an incredible challenge', says Butler. Character, a sense of place and easy access to transportation are often difficult bedfellows in city-making. 'So being able to build a park that feels natural: that feels accessible and active in its use and still, beneath it, to have 2000 cars was a real challenge.' How, then, was this resolved? Rather than drawing air from the southern slope, the notion of a 'moat' adjacent to the retail pavilion on the park's northern edge emerged - the BDP-designed restaurant could deal with a large percentage of the supply and exhaust fumes. Removing it and allowing space inside this well and adding bamboo plantings to create a sense of green could kill two birds with one stone. The result is nearly 100sg m of ventilation grilles, fully concealed from the public's view. A conical focus created by BDP as the point of entry and exit to the park also rises up to park level to form a skylight, while sustainable elements include the very fact that the development has a green roof in such a city centre environment. This mediates run-off, collects water and slows down the ultimate percolation into the water system, allowing a certain filtration. It also provides some ambient cooling to the space below, and creating a green park in the centre of any city can reduce the heat island effect. The close proximity of public transport - the bus station - is considered another sustainable measure.

Accessibility was another key challenge, with BDP and PCP working hard to ensure that mobility-challenged users - whether that is people in wheelchairs or mums with prams - should enjoy 24-hour access to every part of the site. The Disability Discrimination Act (DDA), 102 for example, was a necessarily key driver in this move, and Butler is clear that the development goes well beyond the act's strictures. 'One of the things we spent a great deal of time on was lacing paths from the Strand up through to the head of the park', says Butler, 'and I think it is done naturally. It is not a second-class citizen event but rather celebrated with plantings and furniture so that to walk is enjoyable, as it would be for anyone else.'

Davenport identifies this stage of the project and the collaboration with PCP as a particularly rewarding period. 'Looking at the completed routes and spaces, the founding principles of the masterplan have proved robust. The lower level circuit of Paradise Street, defined by the historic inlet, the connection from Lord Street feeding the upper level circuit, and the link to Derby Square, the historic headland and the castle, have all been achieved as a natural transition.'

Indeed, Butler feels that the whole Liverpool One scheme has emerged with credit in many different areas. 'I think it is absolutely brilliant, to be honest', he says. 'That Grosvenor has invested the time and the care to involve so many parties in the creation of something that feels seamless in its level of integration.'

BDP's role as masterplanner has been no simple task in retaining this level of seamlessness. 'It is not easy, and the other thing is that they did not mandate or have a heavy hand in making it uniform', says Butler. 'There is a vitality to it. Most cities evolve over time - of course you get different architects and different materials, but to build so much -2 million square feet at once - it is rare to have it look as though it has evolved over decades.' Top left: Aerial view over Albert Dock towards the PSDA site prior to construction. (Source unknown).

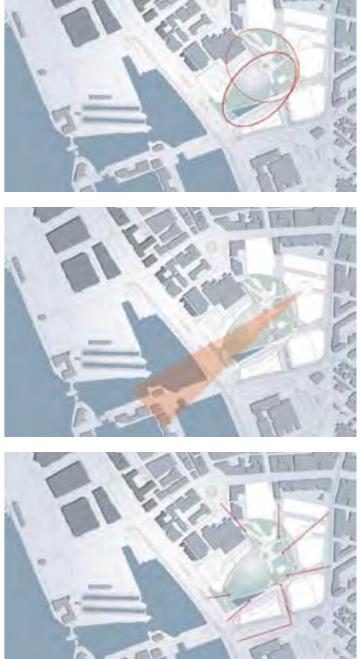
Top middle & bottom left: A pre-construction aerial of the site with Chavasse Park marked and highlighting it as the most significant piece of green space in the city centre. (Source unknown).

Far right: Extracts from Pelli Clarke Pelli concept analysis showing some of the various urban design studies that informed the emerging masterplan. (PCP).









From the outset of the masterplan the park was seen as the centrepiece of the project and the green lung of the city. The challenge for the team was to provide a stunning green space with access for all, improved connectivity, variety and continuous active frontage whilst concealing 2000 parking spaces, servicing and two levels of active shopping below.

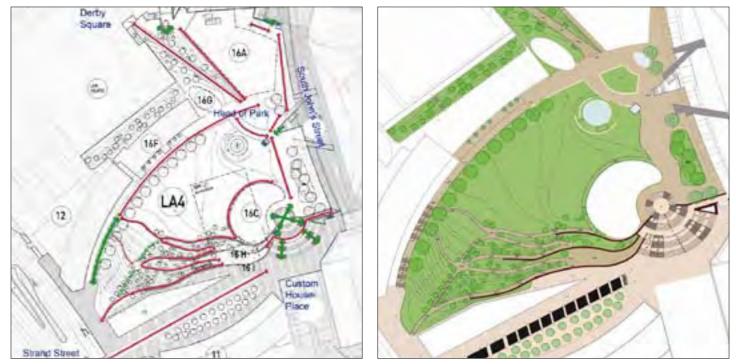
This page: Top right; Critical early study examining the stepped section through the park and leisure terrace. These early BDP drawings stood the test of time with the finished park datums constructed largely as the sketch. (BDP).


level. (BDP).

00 00


Opposite: top left; BDP Opposite: top right; and Pelli Clarke Pelli The final park layout examined numerous integrating private, grand, solutions to achieve access formal, informal, terraced, for all throughout the park. flat, graded, active and (BDP/PCP). event spaces in a single environment. (BDP).







104




This page: Top left; Analysis diagram illustrating the servicing and access capacity below the park. (PCP).
Top right; Further concept work to identify potential volumes and accommodation beneath the park. This ultimately created the two active leisure frontages onto the south facing terrace. (PCP).
Bottom; Looking northward onto the park. (PCP).


Opposite page: Context and scale of the surrounding buildings framing the new Chavasse Park. (Final image version, Uniform).














# active streets





114 A well designed, permeable, and attractive retail-led scheme is all very well, but if it doesn't work for the retailers and shoppers themselves then it cannot be considered a true success. So how has Liverpool One fared in this regard thus far? The answer is pretty successfully, given the national and global picture of economic downturn.

Kevin O'Donovan is the general manager of the 185,000 sq ft Debenhams store on a corner block facing Lord Street and South John Street, and had not worked in the city before he joined on the project's long build-up in September 2007. 'Up until then I'd never even been to Liverpool, actually', he admits. He admits too to not having had a particularly favourable view of the city prior to his arrival, citing negative headlines and his perception of a place with more than its fair share of crime. 'They were very friendly and by the same token proud, passionate people, but perhaps with a reputation for crime and violence. It was maybe a city that you might not feel safe in at the wrong time or location. Having said that, my opinions 12 months on are pretty different.'

Now Ilkley-based O'Donovan stays in Liverpool four nights a week and has seen his opinions change, partially through having spent many nights out in the city: 'I've never, ever felt threatened; I've only ever had good times. I now have a generally different perspective.' Unlike many other cities, he feels that Liverpudlians are a welcoming, friendly lot, and O'Donovan believes it is a city on the up.

So much for the wider city. How about the retailing perspective of Liverpool One? The Debenhams store, designed by Groupe 6 in conjunction with BDP, employs almost 600 people on the Liverpool One site to cope with the large floorspace and shopper numbers. O'Donovan savs there is always a 'halo effect' on opening new stores and Liverpool was no different, especially given the huge expectation, marketing and PR around the event. 'It was the biggest thing to have opened in the UK for a long, long time', he says. 'Probably since they regenerated the centre of Birmingham with the Bullring.' This expectation and excitement translated into a 'very, very busy first couple of months from the end of May to the end of July', but, understandably, national and global economic pressures had an effect on performance following that period. 'Sales were very good to start with; then they've been challenging, like they have been everywhere else. But overall we're really pleased in the five months that we've been trading in Liverpool.'

Footfall has been good overall, too. O'Donovan reports that the Liverpool figures are certainly ahead of those in other Debenhams stores around the country in other big cities. 'We've exceeded the target and projections we set ourselves in Liverpool', he says. Why? 'I'd put that down to a number of things: pentup demand in Liverpool – the shopping offer was pretty poor in all sectors – and there had been no investment. With the exception of the Met Quarter, it hadn't really changed much in 20 years.' What O'Donovan calls the Scouse passion and desire to be loyal to Liverpool drew some of that pent-up demand, because, he says, the locals were previously shopping in Manchester and at the Trafford Centre. 'There has been some diversion and deflection from areas like Warrington and Chester too - I think people were keen to spend some money and have some choice about where to spend their

money in Liverpool. Notwithstanding that, I think it is a super, super development as well. I think they're very proud of it, and they should be.'

The design of Liverpool One is a particularly praiseworthy element, with O'Donovan citing the fact that it is not a traditional covered shopping centre being one of its strongest points. 'I like the fact it links the city with the docks and is not a cosseted shopping centre environment. I like the fact that it is mostly open to the elements. I think it's in a great location and the quality of the shop-fitting, the build and the finish has been really good. You can see that in the way that the people of Liverpool are respecting it.'

The high quality of the project extends even to the car park, which O'Donovan commends as a well-planned, coordinated and thought-out element of the wider scheme.

Whilst being at Liverpool One has not made Debenhams think again about where they locate in future, the relatively higher investment the retailer made on the finish and the fittings of the Liverpool store has led to two recent awards for the design of the shop and its interior. Statistics about visitor numbers to the wider scheme also show that BDP's masterplan has been a successful strategy, with Experian numbers likely to show that Liverpool is rising up the national retail ladder.

Debenhams is just one of the many retailers to commend the vibrant environment that has been created. 'We're very happy and proud to be there and to be one of the main anchor tenants', says O'Donovan. 'Our relationship with Liverpool One and Grosvenor has been good and I think it will only ever do one thing – and that is to take Liverpool from strength to strength.'



Cool and warm light were used to differentiate the hierarchy of routes through the project. The feature lighting demonstrates a sensitive use of colour to highlight the more active leisure areas and main viewpoints.

116 Taking the opportunity to reflect, Davenport sees Liverpool One guite understandably as having been the project of a lifetime. 'It's not too often that you are able to lead a team and a project that quite simply generates a sea change of fortune in your own town or city', he says. Many have asked him what facet of the project he is most proud of and what one moment he recalls above any other. 'For me it was the 29th of May 08, the day of the first phase opening', he says. 'Within minutes of cutting the ribbon, the streets were active and back to life, people enjoying the spaces, the city reconnected, Lord Street reinvigorated. Fundamentally, seeing the city on an upward curve once more - principally through Grosvenor's commitment and investment was hugely rewarding.'

One of the cornerstones of the masterplan, the project's permeability and interaction with surrounding quarters, has been demonstrated clearly by published figures. These indicate, in addition to Liverpool One's own success, a significant rise in footfall to both the adjacent high street and the Albert Dock as a result of the masterplan and improved city connections.

## Leading lights, 24/7

Successful city regeneration cannot be just about the quality of the daytime environment but how the spaces and streets live, work and function, 24/7. Liverpool's night-time economy is famous with particular quarters becoming magnets for social activity. 'Although the income per head in the city is relatively low against the national average, Liverpudlians know how to spend their money and enjoy it', says Davenport. Like so many other aspects of Liverpool One's evolution, the approach to the lighting design has embraced not just the context of the project but its city centre environs. With so many fine buildings and landmarks framing the site, a vital role of the masterplan was the establishment of vistas and visual references in both a daytime and night-time context. The BDP lighting team set about the task by initially undertaking an assessment of the city centre's lighting addressing feature buildings, public spaces and public highways. This evolved after several weeks of study into a comprehensive report identifying both the stronger and weaker areas and critically setting the context in which to integrate the Liverpool One lighting proposals.


The buildings and public realm areas across the entire site are connected by a lighting scheme designed by BDP and headed by lighting director Laura Bayliss. As Laura explains 'It was important for us to create a sense of intimacy and human scale in such a large development'.

Involved from the outset, BDP's lighting team were able to implement a design strategy that would link all aspects of the masterplan seamlessly. Part of the designers' task was to also relate the lighting of the redeveloped area with the existing lighting schemes of the surrounding areas and take into account Liverpool City Council's own lighting strategy. The proximity of existing lighting schemes inevitably impacted on the lighting design of the new quarters and it was important to create clear visual links between the development and existing areas.

The lighting scheme worked to highlight specific nodal points, the character of each of the zones or 'quarters' and key architectural features within each quarter. To ensure the lighting works in harmony with each building as well as the wider masterplan, Laura and her team collaborated across the wide group of architects at the earliest design stages to integrate lighting into the architecture. A 'no clutter' approach to the design was also important by incorporating light fittings seamlessly into the public realm, such as within benches and handrails, the lighting creates minimal visual impact during the daytime hours but maximum impact at night.

The main theory that underpins the lighting masterplan however is based on the 'phototropic effect'. In the same way that plants are drawn towards the light, the lighting designers at BDP saw that people are too. This theory informed decisions on which facades should be lit, which routes should have a cool brighter light over other routes and considered light in relation to people and vehicular movement.

Lighting is also used to affect and encourage movement between previously unrelated areas and to certain aspects of the scheme. An example of this can be seen on the cinema bridge link. Careful integration of lighting equipment into the underside and perimeter of the bridge draws attention to the Liverpool One Information Centre below.




118 This page: Soffit treatment to cinema link bridge above Wall Street.

> Opposite page: Top left; Dramatic impact of ' the cut', the zig-zag leisure connection from Paradise Street to park level.

> Bottom left: Dramatic lighting to the lift core and Galleria leisure space, linking the park with Paradise Street.

**Far right:** Ever changing. The zig-zag stair from Paradise Street.











Opposite page: Top; Further views of Paradise Street and the zig-zag leisure connection Bottom: looking back down the cut towards Paradise Street, College Lane and ultimate Ropewalks connectivity. This page: Looking north on the leisure terrace towards Debenhams and the wonderful North John




122 This page: Point of arrival by

car. The BDP designed cone was the subject of extensive study modelling by the lighting team. Natural daylight is reflected off adjacent surfaces to reach all four levels of the car park.

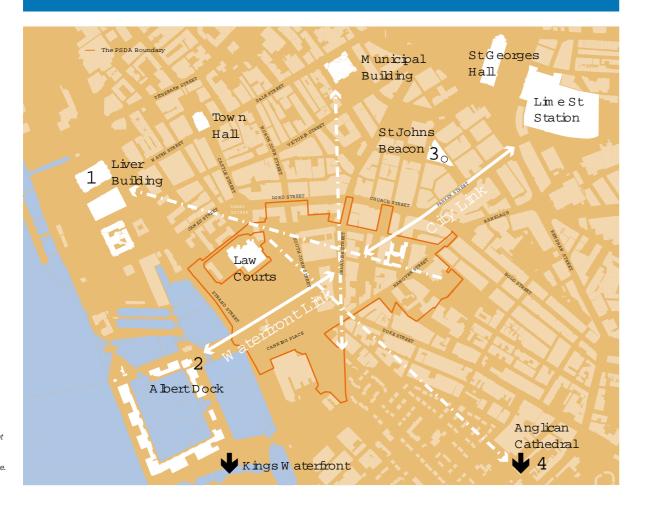
Opposite page: at night-time the cone takes on a different mood and incorporates special built-in features for seasonal events.

tim Witten and the Avenue in a



Liverpool has the greatest density of Grade 1 listed buildings outside London and a world famous sky line. So why not celebrate it? Davenport goes on to explain. 'I was determined from the very early days of the project to ensure that the city's landmarks were celebrated and enjoyed as part of the project. In any urban environment, enclosed or open, a sense of orientation is vital. What better than to achieve this by views onto some of Liverpool's most famous buildings?'

Although now simply framed, these vistas took several years of careful planning and execution across many teams to achieve.





Extract from the masterplan. Diagram defining the important visual connections from within and outside of the site curtilage. (BDP).

## Connecting with the city.

This page: top; new and old framing Paradise Street.

Bottom right; Glimpsing the city skyline from the park.

Bottom left; Dramatic view

126 of the Liver Building, the ultimate Liverpool landmark, from College Lane.









# beyond 2008





130 Liverpool One reflects a long-term vision for the city and, like any major project, it will take time to bed in, for the landscaping to mature and for locals to get to grips with the new part of city they have inherited.

But beyond the opening, and beyond the year of Liverpool's Capital of Culture tag, what will be the legacy? Just what is on the horizon next for this constantly changing region?

Andrew Teage, urbanism director with BDP, is charged with a lot of the front-end, visionary planning and regeneration work for the practice. His task has been, in part, to cement BDP's position in the city and on Merseyside.

One of these areas of interest is Liverpool's North Shore. This is the area from the edge of the Liverpool CBD or city centre, right the way up to the South Sefton boundary, adjacent to the wards of Everton, Kirkdale and Anfield. It is a 330 hectare site for which BDP has prepared a vision framework for Liverpool Land

## This page and opposite:

Long term potential of Liverpool's Waterfront, (BDP)

## Opposite: Far right;

Connectivity and integration in a city wide context taken from BDP's visioning framework study for 'Northshore'. Liverpool as 'One City' with the potential for one of the finest waterfronts in the world.

Development Company before it was brought into part of the new Liverpool Vision. 'It was to set the 50-year vision of what that area could be', says Teage, 'which has subsequently generated an infrastructure study looking at the key elements of primary transport infrastructure that would need to service an expanded city centre into North Shore.'

North Liverpool, which includes North Shore, is one of Liverpool Vision's key action areas and BDP is keen to maintain its dialogue with the organisation to try to see it into fruition, providing a framework for investment and development. This would sit alongside things like Peel Holdings' Liverpool Waters project, a 150-acre site that stretches from Princes Dock in the south to Bramley Moore Dock in the north.

BDP has also sought to look beyond traditional regeneration relationships and begun engaging with organisations such as the Liverpool Biennial, who are interested in

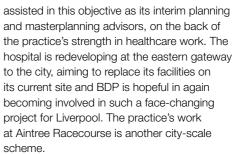
examining how public art might be used to kick-start regeneration in the north Liverpool area. 'In that context, BDP has begun to evaluate the regeneration potential along the Leeds Liverpool canal', says Teage.

In seeking to contribute to areas beyond Liverpool One and North Shore, Teage has been looking at housing market renewal areas in South Sefton in terms of masterplanning and supplementary planning documents, alongside other masterplanning and architectural work over the water in Woodside. 'It is really looking at Liverpool and Wirral, Birkenhead, down as far as Widnes and up to Southport as being one city, plugging into the city region agenda.'

The general aim is to move beyond this bedrock by engaging with organisations, individuals, businesses outside of normal professional relationships. BDP kick started this process with a Christmas event looking at Ropewalks past, present and future held jointly with Renew North West, RIBA and FACT (Foundation for Art & Creative Technology), inviting the wider business, cultural and creative community of Ropewalks to debate where the area should be aiming and how could BDP help in that process?

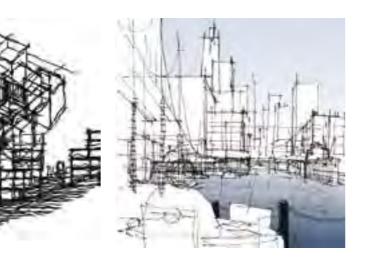
'We're here in the city, we're a key part of the city, and we want to be involved in the wider regeneration', says Teage. The urbanism group's role is to facilitate this process, learning lessons from Ropewalks and applying them to wider development work in areas as far as Speke, North Huyton, and Widnes. 'We feel passionate about the city', says Teage. 'We think about how these things impact on the whole city, not just the particular project that we're working on.' BDP has followed this up with its 10th birthday celebration party, this time exploring the success of the cities renaissance and looking to its future.

The Royal Liverpool and Broadgreen University Hospital is another organisation looking at wholesale change. BDP has



'It's picking up some key, large-scale The cultural link has also spread to

architectural schemes that we've been involved in and applying them to a wider spatial context, particularly their role in transforming the nature of a city, and then delivering against this to ensure BDP's legacy as key agents of change within Liverpool.' China particularly in 2006 when Liverpool and Shanghai's sister city relationship was formalised by the Liverpool-Shanghai Partnership. This cultural link and relationship







will be furthered, when Liverpool, with the oldest Chinese community in Britain, will be one of only two UK cities to host a pavilion at the 2010 World Expo in Shanghai. BDP is again hopeful that it can help the city council put together a story on the back of its work at L1, Ropewalks and North Shore, to present Liverpool in the best possible way on the global stage, under an urban regeneration best practice banner. 'That's another exciting step forward for Liverpool', says Teage. 'It will put Liverpool firmly back in the international eye.'

When it comes to Liverpool One as a significant, city-changing project, Teage feels that it has helped cut what had become the barrier of the Strand and the old park from the city centre, effectively integrating the Ropewalks and Bluecoat Triangle. 'I think that the way that the masterplan, from the very first principles, has looked at integrating Church Street, Lord Street, Ropewalks and, to a lesser extent, the Baltic Triangle areas, has been very successful.



## This page and opposite:

Growing the Greater City of Liverpool. (BDP).

132

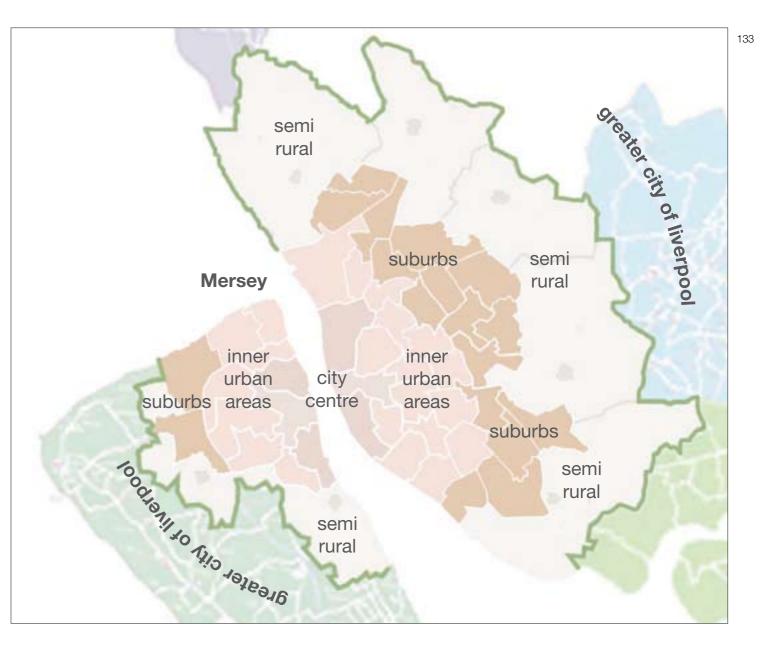


If you walk down Seel Street and Duke Street, you don't get the feeling that you're moving from a smaller-grade cultural area into a big retail development; it doesn't hit you. It's a gradual change. You're then suddenly into this dramatic retail environment and then, crikey, you're onto this fantastic waterfront.'

Finally, another viewpoint from another key Liverpool fixture: David Wade Smith, a retailer in Liverpool for many years - in the 80s and 90s as part of the Wade Smith retail designer and sportswear group that was sold to Arcadia in the late 90s - is clear about the impact Liverpool One has had and will continue to have, going forward. As a founding member of Liverpool Vision and board member from 1999 until 2008, plus chairman of Liverpool's Chamber of Commerce, Wade Smith is certainly wellplaced. But he condenses successful citymaking into only a few key constituents. 'One of my principal expressions is that great places to visit are great places to live, work and invest', he says. This, he believes, underpins the importance of the visitor economy. 'Liverpool One is the biggest single investment by financial scale that the city has ever seen', he says. How has it been achieved?

The success of the scheme, Wade Smith believes, has been down to partnerships pulling in the same direction, but he too has his eyes on the future. 'The great thing about the Capital of Culture bid', he says, 'was that it was 2008 in relation to our timing but it was again intended to be a midway point, a milestone on the way to a longer vision extended specifically to 2015 but also beyond, setting us up for the 21st century. It has been nothing short of miraculous.'

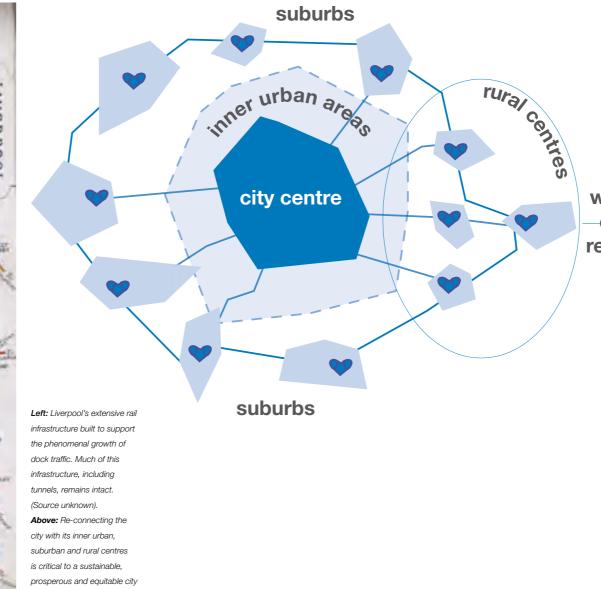
Teage agrees that regenerating Liverpool is an ongoing process and that the next step is almost as important as those that have come before. The Northern Way is one initiative that has the potential to encourage city regions to come together for the maximum benefit of the wider area and BDP's urbanism group encourages such cross-border synergy in the regeneration and masterplanning work it undertakes in the region. Another might be the legacy of the Capital of Culture celebrations, which segued neatly with BDP's own 10th birthday in Liverpool and the launch of Liverpool One. There is work to be done, however, in shining the regeneration light a little further afield, providing infrastructure and connecting the key district centres with the heartland. 'Liverpool city centre has achieved a lot, but the Knowsleys, the St Helens', the Huytons, the Seftons that sit on the city boundary - they aren't integrated with that exciting change that is happening in the city centre', says Teage. 'For Liverpool to take that next step there needs to be a lot more cross-boundary collaboration and partnership, sharing the benefits of the city's success and ensuring that the suburbs and the inner cities continue that regeneration journey.'



The city's basic infrastructure is therefore 134 critically important. In this context the city is fortunate. Liverpool's arteries and veins - its goods and passenger transport infrastructure stretching back to 1938 - were magnificent. With some foresight, and a little fortuitous neglect, the city has retained the basics of an infrastructure befitting a second city of Empire. But if Liverpool is to come back and stay, if the population drain is to be significantly reversed and if the city of Liverpool is to be more than a million again, the city needs it all back - and that includes the trams. It needs re-opened lines, re-opened stations, re-opened tunnels, the overhead back on the waterfront, better freight connections and, ultimately, another Mersey crossing. Amazingly, because most of the unused tunnels, stations, rail beds, loop lines, tracks and alignments are still there, the cost per capita would be lower than anywhere else in Britain. This is a huge advantage for Liverpool of which central government ought to be aware.

Ultimately, BDP is well placed to help ensure the city stays on track. 'We've been involved with major change in Liverpool for the last ten years and we want to continue to engage with that in this exciting time, post-2008, through new initiatives, through North Shore, Liverpool's Southern Gateway and wider masterplanning in some of these suburban authorities', says Teage. 'We want to try and push home that the city centre really needs to connect with the rest of the city region. Otherwise, it is not going to take that next step.'





and city region. (BDP).

wider city region

There is work to be done in shining the regeneration light a little further afield, providing infrastructure and connecting 135 the key district centres with the heartland. Liverpool city centre has achieved a lot. but the Knowsleys, the St Helens', the Huytons, the Seftons that sit on the city boundary - their integration is another major challenge that lies ahead. For Liverpool to take that next step there needs to be a lot more cross-boundary collaboration and partnership, sharing the benefits of the city's success and ensuring that the suburbs and the inner cities continue that regeneration journey...

# epilogue

In an age when the general thrust in retail is towards know-how and a green lung of a park. And, whilst 137 homogeneity - where a high street in one part of the crossing of the Strand is not perfect, the city the country can look pretty much like another, many is in touch with its waterfront once more, and the hundreds of miles away, it is heartening that the wartime bombings that did so much damage, idea of 'place' can still be a driver in a large, city dislocating and disconnecting Liverpool, look to centre urban regeneration scheme. Whilst it would have been replaced by a vibrant chunk of city, neatly knitted back into the urban fabric once more. In the have almost certainly been far easier to create one large, monolithic project, carried out by a single course of researching this book it became clear to design hand, it is much to Grosvenor and the city this writer the crucial ingredient of success was a council's credit – and BDP's humility and ingenuity design champion holding the vision together, taking - to recognise that cities are in the main made up of the city with him, enriched by the design skills of many different atmospheres, materials and styles. over twenty architects under BDP's robust - but So it is with Liverpool One. In the final reckoning and challengeable - masterplan. across this major development site, there is no loud Eight hundred years on from the city's clunking of gears. Rather, there is an admirable, inception, what has resulted is part of a long-term slick (but not corporate), and gradual change from vision for the future. Liverpool, at last, looks to be guarter to guarter, unified by civic, pedestrianback - on the very spot it embarked from. friendly permeability, and underpinned by technical David Taylor

## acknowledgments

8

## the team

core masterplanning team	site	architects
Grosvenor	1	Dixon Jones
BDP masterplanners	2	Page \ Park
		Ū
Capita Symonds highways designers and health and safety advisers	3, 3A / B	Haworth Tomp
Davis Langdon	4A	Brock Carmich
cost consultants	4B	Brock Carmich
Drivers Jonas planning consultants	4C	Brock Carmich
Nightingale Associates	5A / B	Stephenson Be
access consultants	5A façade	Hawkins \ Brov
Pelli Clarke Pelli Architects urban design consultants	6	Glenn Howells
Tenos	7/7A	Haworth Tomp Brock Carmich
fire strategy consultants	8	Greig & Stephe
Waterman Partnership structural and environmental engineers	8 (pavilion)	FAT
WSP Group	9	CZWG Archited
infrastructure and building services engineers	10	John McAslan
	10A	Wilkinson Eyre
property / planning consultants	11	Squire and Par
Edmund Kirby	12	Pelli Clarke Pel
CBRE	13A	BDP
Cushman & Wakefield	13B	Allies and Morr
Keppie Massie	13C	BDP
Strutt & Parker	13D	BDP
Tushingham Moore	14	BDP
	14B façade	Marks Barfield
contractors	15	Groupe 6 with
Balfour Beatty east of Paradise Street	16F	BDP
Kier	16G	Studio Three
Hilton Hotel	17	Wilkinson Eyre.
Laing O'Rourke west of Paradise Street	17A	Wilkinson Eyre.
Mansell	18	Leach Rhodes
Site 8	19 / 20	Austin-Smith:L
	21 / 22	
	21722	To be appointe Other teams: Craig Foster Ar Owen Ellis Part

executive	architect	role

site	architect
6	BDP
10	BDP
11	Aedas
12	Brock Carmichael Architects
13B	BDP

139

## engineers

Arup
FHP
Hoare Lea
Paul Moy Associates
Pell Frischmann

okins

hael Architects

hael Architects

hael Architects

wn

Architects

okins with hael Architects

nenson

ects LLP

+ Partners

Architects

artners

elli Architects

rrison

d Architects

BDP

e.Architects

Architects

Walker

Lord

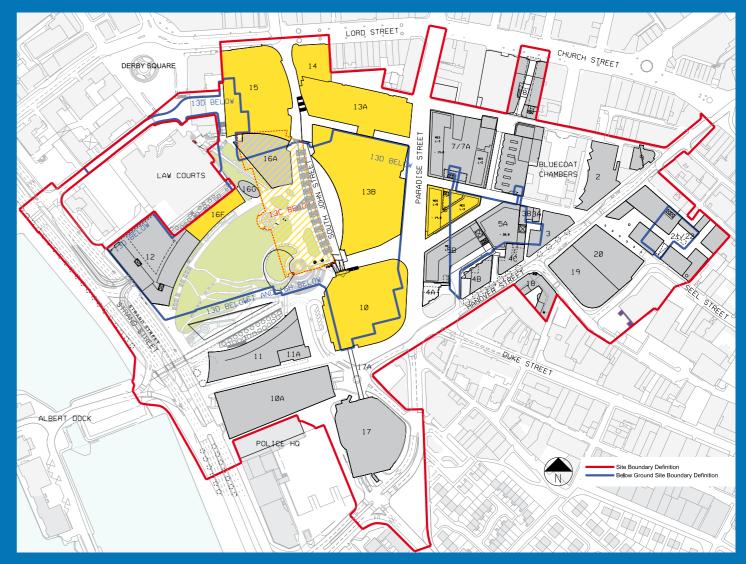
rchitects rtnership

## 140 the BDP team

MASTERPLAN TEAM			EXECUTIVE ROLE	LANDSCAPE MASTERPLAN	LIGHTING MASTERPLAN
Overall Responsibility Terry Davenport	Concept & Executive Role		Overall Responsibility Stephen Gillham	Phil Moss	Barrie Wilde Elga Niemann
Peter Drummond	Site 13A	Rhodri Evans	Site 6	Landscape Concept	Lighting Concept
Richard Rees	Andrew Barber	Richard Lloyd	Adam Hiley	<b>Overall Responsibility</b>	Overall Responsibility
	Chris Hernon	Russell Cross	David Cummins	Paul Taylor	Laura Bayliss
Andrew Barber	Chloe Yearsley	Sasa Simeunovic	John Doyle		
Ed Butler	Gary Wilding	Terry Lynch	Kevin Blinkhorn	Adam Vickers	Brendan Keely
Frances McGowan	Jeremy Sweet	Tom Bates	Ronan Connelly	Darrell Wilson	Chris Lowe
Jamie Scott		Tom Corbett	Sam Huscroft	Franziska Schoder	Karen Ilhau
Katrina Thompson	Site 13C	Tom Higgins		Kate Pinnock	Katja Nurminen
Melanie Boulton	Austin Holmes		Site 10	Paul Taylor	Laura Bayliss
Rob Shackleton	David Ng	Site 14	Gareth Jackson	Sally Bower	Laura Mackay
Roy Taylor	Gavin Elliott	Alistair Elder	John Doyle		Melisa Stears
Saxbourne Cheung	Karen Harper	Andrew Barber	Mike McDonald		
Steve Gillham	Mark Davies	Brenda Coughlan	Ronan Connelly	Landscape	Lighting Delivery
	Natalia Maximova	David Mayers	Sam Huscroft	Executive Role	Brendan Keely
	Neil Serridge	Gareth Gazey	Terry Lynch	<b>Overall Responsibility</b>	Chris Lowe
Shop front Handbook /	Peter Horrocks	Jonathan Rawstram	Tim Humphries	Karen Howell	Karen Ilhau
Tenant Liaison	Rhodri Evans	Kevin Blinkhorn	Tom Bates		Katja Nurminen
Ben Lilley	Terry Lynch	Sandy Fergusson	Tom Corbett	Adam Vickers	Laura Bayliss
Bob Goulden	Tony Marshall	Tom Greig		Carl Horsdal	
Rob Shackleton			Site 13B	Darren Lynskey	
	Site 13D	Site 15 Groupe 6/BDP	Anita Ng	David Wilson	BDP Co-Managemen
	Austin Holmes	Damien Gaudin	Barry Oldham	lan Foster	Chris Slack
	Chris Lloyd	Dave Cummins	Chris Lloyd	James Millington	Gareth Hughes
	Christian Grootveldt	Eamon Doyle	Jessie Qui	Jenny Ferguson	Hossam Abdalla
	David Cornett	lan John	John Ellam	Sally Bower	Norman Hewetson
	David Ng	Jenni Adshead	Jonathon McCrone		Terry Shinn
	Graham Cavanagh	Mark Crocker	Luke Green		
	Jonathon McCrone	Mark Wilson	Matt Oliver	Support to Chavasse	
	Julie Winrow	Stephen Charles	Matt Rowe	Park Executive Team	
	Ken Taylor		Tom Higgins	Willerby Landscapes	
	Kevin Blinkhorn	Site 16F		with ALD	
	Kevin Horton	Julien Marchand			
	Larry Cupit	Peter Woodcock			
	Paul McMullen	Russell Cross			

## BDP's role in Liverpool One:

- Masterplanners
- Architects for sites; 13a, 13c, 13d, 14, 15 (in collaboration with Groupe 6) and 16f
- Executive architects for sites; 6, 10 and 13b
- Concept landscape design for all public realm areas, Chavasse Park in collaboration with Pelli Clarke Pelli
- Executive landscape delivery across the whole project
- Lighting masterplan
- Concept lighting design for 16 sites



## 142 picture credits

The author and the publisher gratefully acknowledge the people who gave their permission to reproduce material in this book. Whilst every effort has been made to contact copyright holders for their permission to reprint material, the publishers would be grateful to hear from any copyright holder who is not acknowledged here and will undertake to rectify any errors or omissions in future editions.

I = leftr = right, t = top, b = bottom

All drawings are courtesy of the relevant architects, published with their permission

Photography p 2 © Mills Media

p 20 © Bruno Vincent / getty images

p 28(t) © David Millington Photography. Courtesy of Brock Carmichael Architects

pp 5, 28(b), 108(l), 109 (l), 110, 111, 113, 115, 118, 119(l), 119(b), 122, 123, 125, 126, 127, back cover © BDP (David Barbour)

p 29 © Richard Cooper, Photoflex for Urban Splash

pp 99, 109(r), 119(r), 120, 121 © David Thrower at Redshift Photography Ltd

p 108(r) © BDP (Sanna Fisher-Payne)

p 117 © webbaviation.co.uk

p 144 © David Millington Photography

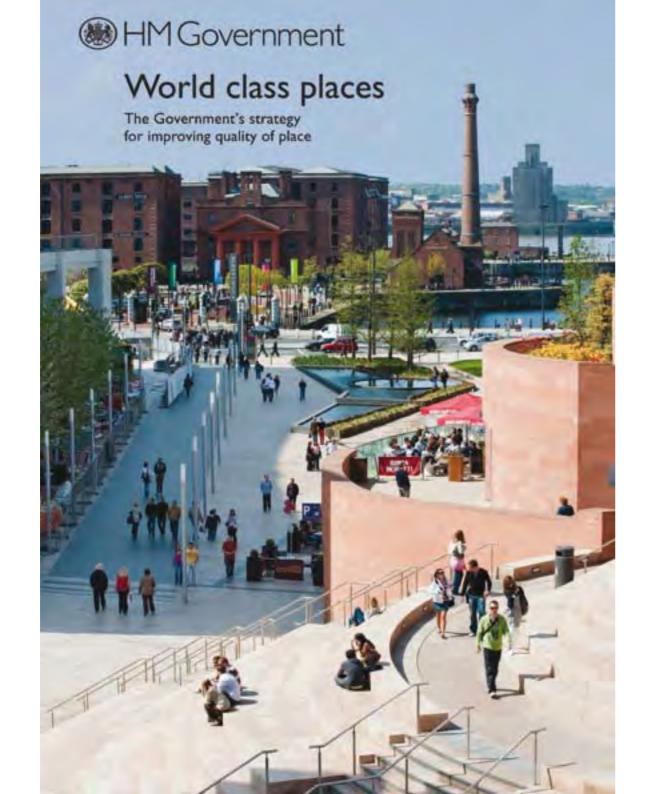
## interview list

Park)

bibliography

## about the author

Bill Butler (PCP) Liverpool 800 -David Taylor is a journalist who specialises in writing about architecture, property and design. A former Culture, Character Terry Davenport (BDP) acting editor of The Architects' Journal, he has & History, edited by curated exhibitions on subjects such as the Thames Jim Gill (Liverpool Vision) Gateway, London's suburbs, and the office of the John Belchem ISBN future at the New London Architecture Gallery, edits 1-84631-035-0 Rod Holmes (Grosvenor) the London Property Review, is business editor of Liverpool University World Architecture News and contributes regularly Graham Haworth to other magazines in the UK and US. He was Press (Haworth Tomkins) on CABE's writers' panel for four years and has contributed to books including '1001 buildings you Ken Moth (BDP) must see before you die' (Cassell Illustrated), and Architecture and Commerce - New Office Design in Kevin O'Donovan London (Wordsearch). (Debenhams) David Page (Page & Richard Rees (BDP) Trevor Skempton (LCC) Mike Storey (LCC) Andy Teage (BDP) David Wade Smith additional contributions Special thanks to my colleague Rob Shackleton, for to text - Chapter 4 his assistance in the production of this publication. Planning strategy; Terry Davenport. Julia Chowings (Drivers Jonas).



Front cover of the recent HM Government publication: 'World class places' featuring Liverpool One and the waterfront connection.

© CABE/David Millington Photography



Contact Terry Davenport

11 Ducie Street Piccadilly Basin PO Box 85 Manchester M60 3JA

www.bdp.com

## BDP.